



Glacial–Interglacial Cycles and Early Human Evolution in China

Zhenyu Qin 🕩 and Xuefeng Sun *

School of Geography and Ocean Science, Nanjing University, Nanjing 210023, China; mg21270019@smail.nju.edu.cn

* Correspondence: xuefeng@nju.edu.cn

Abstract: China is a crucial region for investigating the relationship between climate change and hominin evolution across diverse terrestrial ecosystems. With the continuous development of palaeoclimatology, chronology, and archaeology, the environmental and hominin record of the Early and Middle Pleistocene in China is steadily accumulating, shedding light on the effects of climate change on the distribution of early human settlements and population dynamics. However, the migration and dispersal of these early humans within long-term climate fluctuations and their underlying mechanisms remain to be clarified. Based on the spatial-temporal distribution of 95 Early to Middle Pleistocene archaeological sites in China, we found that intensified hominin activities gradually shifted southward under the influence of multiple glacial-interglacial cycles. The frequent bidirectional movements of these early humans between north and south were assumed as follows. During glacial periods, hominins living in North China migrated to southern areas, while inter-glacial periods witnessed the northward expansion of hominins inhabiting South China. Among all the potential driving mechanisms, we suggest that the available resources in terrestrial ecosystems may be the most fundamental factor. Combined with paleoenvironmental and archaeological records, we provide an Asian perspective for a better understanding of how the glacial-interglacial cycles shaped early human evolution.

Keywords: glacial–interglacial cycles; climate change; migration and dispersal; hominin evolution; terrestrial ecosystem; East Asia; Early and Middle Pleistocene

1. Introduction

The adaptation to climatic change has played a significant role in the evolutionary history of hominins [1–3]. The Pleistocene era, characterized by extensive glaciation, witnessed substantial shifts in the Earth's climate [4–6]. The advance and retreat of glaciers resulted in repeated alternations between glacial periods and warm interglacial periods, referred to as glacial–interglacial cycles [7,8]. Such cyclic fluctuations in climate had a profound influence on hominin activities across various regions of the Eastern Hemisphere, e.g., [9–13]. The investigation of the impact of climate change contributes to a deeper comprehension of its underlying mechanisms and helps us adjust socio-natural systems [14,15]. Since the last century, scholars have analyzed the relationship between climate and hominin evolution in Africa from different perspectives and proposed a variety of hypotheses, e.g., [16–24]. In Europe, population dynamics during the Middle Pleistocene were vividly described by models such as "ebb and flow" and "source and sink" [25–28]. However, hypotheses about climate–evolutionary linkages for Asia are relatively limited.

Asia is a key area for investigating the correlation between early human activity and climate change [29–32]. The abundant and continuous Quaternary deposits (e.g., loess–paleosol sequences, fluvial–lacustrine deposits) in China not only preserve large numbers of archaeological sites but also provide high-quality paleoenvironmental data [33,34]. With the advancement of archaeological excavations and dating techniques, the understanding



Citation: Qin, Z.; Sun, X. Glacial–Interglacial Cycles and Early Human Evolution in China. *Land* 2023, 12, 1683. https://doi.org/ 10.3390/land12091683

Academic Editor: Deodato Tapete

Received: 9 August 2023 Revised: 21 August 2023 Accepted: 22 August 2023 Published: 28 August 2023



Copyright: © 2023 by the authors. Licensee MDPI, Basel, Switzerland. This article is an open access article distributed under the terms and conditions of the Creative Commons Attribution (CC BY) license (https:// creativecommons.org/licenses/by/ 4.0/). of the climatic impact on hominin activity in China is gradually advancing. For instance, Lu et al. discussed the interaction of the Earth's surface processes with early human occupation [35]. Sun et al. discussed the relationship between hominin activities and glacial-interglacial climate change in the Qinling Mountains region [36]. Yang et al. examined the distribution of archaeological sites during the Early and Middle Pleistocene in China to understand the long-term impact of geography and behavior on hominin populations before, during, and after critical climatic events [37,38]. Recently, increasing evidence has demonstrated a southward migration and northward expansion of the hominin population during long-term climatic fluctuations, e.g., [36–40]. Nevertheless, most of these studies did not elucidate the driving mechanisms of population dynamics. Although some scholars summarized the spatio-temporal distribution of early human settlements, they did not explain the fundamental reason for this phenomenon in detail, e.g., [39,40].

Migration and dispersal are both vital adaptive strategies for seeking suitable habitats, serving as pivotal links in the process of hominin evolution [41–43]. Given the close relationship between population dynamics and cultural innovation, genetic diversity, and cognitive improvement [44–46], understanding the spatial-temporal distribution of hominin settlements is of great concern to archaeologists, geneticists, and paleoanthropologists, e.g., [37,39,47–49]. In this paper, we aim to synthesize the movement patterns of early humans in China during long-term glacial–interglacial climate change and discuss the potential driving mechanisms.

2. Materials and Methods

2.1. Geographical and Archaeological Settings

China (73°33′–135°05′ E, 3°51′ N–53°33′ N) is located in East Asia and spans nearly 50 degrees of latitude from north to south, with the climatic zones from south to north being tropical, subtropical, temperate, and cold temperate, respectively [50]. China is greatly influenced by the alternating summer and winter monsoons, making it the region with the most typical and significant monsoon climate worldwide, e.g., [51,52]. In summer, the warm and humid East Asian Summer Monsoon (EASM) and the India Summer Monsoon (ISM) blow from the low-latitude ocean to the interior of the Asian continent, bringing abundant monsoonal rainfall to China [53]. In winter, the dry and cold East Asian winter monsoon (EAWM) transports dust from the Asian deserts to East Asia and the North Pacific [54].

The Qinling Mountains, located at about 32° N– 35° N, are the natural boundary between the north and south of China in terms of geography, climate, flora, and fauna [55,56]. At present, the northern region of the Qinling Mountains is characterized by a temperate monsoon and a temperate continental climate, encompassing semi-humid, semi-arid, and arid areas [50]. The annual precipitation in these areas usually does not exceed 800 mm, while the winter temperature remains below the freezing point (0 °C) [50]. The vegetation of northern China is dominated by warm temperate deciduous broad-leaved forest and steppe, and the fauna is represented by open grassland species [57]. The southern region of the Qinling Mountains is characterized by a subtropical monsoon climate, featuring annual precipitation exceeding 800 mm and winter temperatures above 0 °C [50]. The vegetation of southern China is dominated by tropical and subtropical evergreen broad-leaved forests [50]. Plant food is available all year round to sustain both hominins and herbivorous animals [57]. The fauna is represented by forest-dwelling taxa adapted to warmth and humidity [58].

Under the influence of the collision of the Eurasian and Indian plates in the early Paleocene and the uplift of the Tibetan Plateau in the Late Cenozoic, China exhibits a geomorphological pattern with a gradual decrease from west to east, presenting as the "Three Gradient Terrains" [59–61]. The first terrain stretches across the Tibetan Plateau in southwest China, with an average elevation of over 4000 m; the second terrain crosses the Kunlun and Qilian Mountains from the Tibetan Plateau to the north and the Hengduan Mountains to the east, with an average elevation of 1000–2000 m. The third terrain is mainly

characterized by the topography of interspersed hills, low mountains, and plains, with an average elevation of less than 500 m [35].

The Early and Middle Pleistocene (~2.4–0.3 Ma, Ma = million years ago) is the period of the long-term evolution of *Homo erectus* and the existence of archaic *Homo sapiens* in East Asia [31,62], such as *Homo erectus* from Yuanmou, Gongwangling, Yunxian, Zhoukoudian, Hexian, and archaic *Homo sapiens* from Dali, Maba, and Panxiandadong Cave [63–71]. Early humans described in this paper fall into both of these lineages. The Chinese *Homo erectus* group has complex physical characteristics and great internal variations and has shown north–south differences in morphological traits [31]. It has been suggested that hominins underwent complex population exchanges, subsistence activities, and environmental adaptations in the late Middle Pleistocene, leading to a diverse evolutionary pattern [72]. According to previous statistics [40], the 95 Paleolithic and hominin fossil sites with published ages during this period are mainly located on the second terrain of China (Figure 1). These Paleolithic sites are clustered in four early human gathering areas, including the Nihewan Basin and the adjacent Zhoukoudian (NHW-ZKD), the Qinling Mountains Range (QMR), the lower reaches of the Yangtze River Valley (YRV), and the south of the YRV (southern China) [40].

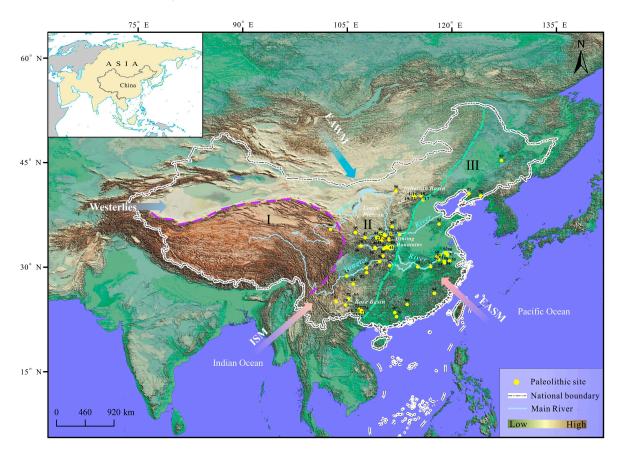


Figure 1. Geographical distribution of 95 archaeological sites from the Early and Middle Pleistocene with numerical age estimates in China [40]. Note: the dashed purple line is the boundary between the first (I) and second terrain (II), and the dashed green line is the boundary between the second and third terrain (III). EASM: East Asian Summer Monsoon; EAWM: East Asian Winter Monsoon; ISM: India Summer Monsoon. The 95 archaeological sites are listed as follows: 1. Shanshenmiaozui; 2. Shangshazui; 3. Putaoyuan; 4. Shigou; 5. Lanpo; 6. Majuangou; 7. Dachangliang; 8. Xiaochangliang; 9. Banshan; 10. Nanshanbian; 11. Feilang; 12. Madigou; 13. Cenjiawan; 14. Donggutuo; 15. Huojiadi; 16. Maliang; 17. Zhoukoudian locality-1; 18. Zhuwobao; 19. Hougou; 20. Dongpo; 21. Motianling; 22. Queergou; 23. Shangchen; 24. Gongwangling; 25. Xihoudu; 26. Longgangsi; 27. Meipu; 28. Guanmenyan; 29. Yunxian Man; 30. Yuelianghu; 31. Shangbaichuan; 32. Bailongdong Cave; 33. Miaokou; 34. Chenjiawo;

Liuwan; 36. Shuangshu; 37. Qiaojiayao; 38. Yaochangwan; 39. Jiuchang; 40. Luojiacun;
 41. Wujiagou; 42. Pengjiahe; 43. Longyadong Cave; 44. Jijiawan; 45. Maling 2A; 46. Dali Man;
 47. Zhoupo; 48. Dingcun; 49. Yujiashan; 50. Beiyao; 51. Yuling Man; 52. Renzidong Cave; 53. Qiliting;
 54. Chenshan; 55. Yangshan; 56. Maozhushan; 57. Heshangdun; 58. Fangniushan; 59. Hexian Man;
 60. Chaoxian Man; 61. Nanjing Man; 62. Hualong Cave; 63. Lianhuadong Cave; 64. Shilongtou;
 65. Longgupo; 66. Mohui Cave; 67. Yuanmou Man; 68. Fengshudao; 69. Yangwu; 70. Baigu;
 71. Nanbanshan; 72. Nalai; 73. Baifeng; 74. Gaolingpo; 75. Liuhuaishan; 76. Panlong Cave; 77. Baidu;
 78. Yumi Cave; 79. Panxiandadong Cave; 80. Maba Man; 81. Zhangkou Cave; 82. Yanhui Cave;
 83. Xiaohui Cave; 84. Lingfeng Cave; 85. Changyang Man; 86. Xinglong Cave; 87. Dongzhongyan;
 88. Ranjialukou; 89. Jiaojiedong; 90. Dayao; 91. Jinniushan locality A; 92. Miaohoushan; 93. Yiyuan Man; 94. Baishiya Cave; 95. Yangshang.

2.2. Glacial–Interglacial Climatic Changes

Since around 2.7 Ma, the global climate has witnessed dramatic glacial–interglacial cycles on a multi-millennial time scale as glaciers expanded dramatically at high latitudes in the Northern Hemisphere [73,74]. Records of the global monsoon system, high-latitude ice volume, global sea level, and deep ocean temperature all exhibited distinct glacial–interglacial cyclicity [75–79]. During warm and wet interglacial periods, the EASM strengthens and the EAWM weakens, while the opposite occurs during cold and dry glacial periods [51]. The temperature variations between warm and cold cycles could reach an average of 5 °C and even 15 °C in the high latitudes of the northern and southern hemispheres [80,81]. The periodic variation of solar radiation influenced by Earth orbit parameters may be the fundamental driving factor for climatic cycles [82].

A global cooling trend was observed around 1.8–1.2 Ma by paleoclimatic reconstruction, with the temperature cooling gradually by approximately 0.34 °C per 100 kyr [83,84]. Loess-paleosol sequences and pollen records from northern China collectively reflected the increasingly arid and cooling climate of inland Asia [85-88]. During the Mid-Pleistocene Transition (MPT, ~1.2–0.7 Ma), the dominant periodicity of the global climate system gradually shifted from 41 ka to 100 ka, resulting in an intensified contrast between glacial and interglacial periods [89–92]. Major changes in the Earth's climate system include the expansion of ice sheets, the intensification of the EAWM, and the attenuation of the EASM [93,94]. The longer duration of harsh glacial periods caused by MPT may pose a great threat to the hominin population in northern China [36–38]. The Mid-Brunhes Event (MBE, ~0.5–0.3 Ma) was another significant global climate change in the Middle Pleistocene and featured enhanced warmth during interglacial periods, further resulting in largeramplitude glacial-interglacial oscillations, e.g., [95-97]. It is suggested that significant climate fluctuations during the MBE may have played a role in facilitating mid-Pleistocene hominin and behavioral diversity, which could have led to human expansion across wider regions of Eurasia and the extinction or prolonged existence of older lineages, as well as the origin of new species such as "China archaics" in East Asia [97].

Different regions in China made different responses to the glacial–interglacial climatic fluctuations during the Early and Middle Pleistocene. The climate changes observed in the Nihewan Basin over a prolonged period indicated an increasing trend towards aridity, heightened disparities between glacial and interglacial periods, as well as extended durations of harsh cold and dry conditions [98]. For example, a combined mineral-magnetic and geochemical investigation of the Xiantai fluvial–lacustrine sequence revealed a long-term decrease in chemical weathering intensity and consequent increase in aridification in the Nihewan Basin since the Early Pleistocene, providing a general paleoclimate context for early human adaptation in northern China [99]. Loess–paleosol records in western Loess Platea suggest a long-term drying trend since ~1.0 Ma, with two significant abrupt drying events at ~0.65 Ma and ~0.3 Ma [100]. Based on the rainfall estimates over the past 1.1 Ma at the Xifeng section in the central Loess Plateau [101,102], there could have been a potential increase of up to 80% in rainfall levels within the semi-arid western region, while the more humid southern and eastern areas might experience a moderate rise of ~20%

in the interglacial period [98,101,102]. Conversely, in glacial periods, precipitation may decline by ~25% across the plateau, resulting in reduced rainfall ranging from 400–600 mm instead of the previous 600–800 mm [98,101,102]. Under extremely cold and arid conditions, the estimated mean annual precipitation (MAP) was merely 150–250 mm, while the mean annual temperature (MAT) ranged from ~1.5 to 3 °C in the Nihewan Basin [103]. During hospitable periods, the MAT increased by 4–6 °C and the MAP increased by 200–300 mm, resulting in a climate similar to that of the southern YRV today [103]. According to the quantitative climatic reconstruction by Da et al. [96], the MAP was 530 mm and the MAT was 7.9 °C during the warmest/wettest period of the MBE.

In southern China, the red earth sediments contain abundant paleoclimatic information, e.g., [104–107]. In the lower reaches of YRV, phytolith analysis of the Xuancheng profile suggested that frequent activities of Early Pleistocene humans often took place in dry and cool periods during times of milder climates [104]. Ten paleoclimatic wetter periods were recorded by the Jingxian red clay mainly during glaciations since about 0.84 Ma, indicating the regional precipitation should be negatively related to the EASM intensity [105], and the modern anti-phase of monsoonal rainfall between northern and southern China at glacial-interglacial timescales appears to have existed since the late Early Pleistocene [105]. In Bose Basin, the analysis of clay minerals, iron oxides, and geochemical indicators of the Gaolingpo profile suggested that the regional climate was temperate to warm temperate and then became warmer and more humid with a warm temperate to subtropical climate during the late Early Pleistocene to late Middle Pleistocene (~1.4–0.3 Ma) [106]. The increasingly warm and wet conditions during paleosol formation were also revealed by the Dawang red earth sediments in the northern Bose Basin [107]. In Chongzuo City, stable carbon and oxygen isotope analyses of mammalian tooth enamel samples from two caves showed the regional climate became wetter from the Early Pleistocene to the early Late Pleistocene, which may be due to the intensified glaciations [108]. This is consistent with the palynological records from Queque Cave, which showed that since the late Early Pleistocene, there has been a shift from temperate to warm conditions (MAT of 11.3–15.4 °C; MAP of 601.1–1076.1 mm) to probably subtropical humid conditions (MAT of 12.6–18.6 °C; MAP of 784.7–1523.1 mm) [109].

Based on the paleoclimatic evidence, it seems that both temperature and precipitation in South China were notably higher than those in North China under the impact of the glacial–interglacial climatic oscillations, which would have had different impacts on early human evolution in China, e.g., [38–40].

2.3. The Chronological Sequence of Early Human Evolution in China

The specific information on the 95 sites of the Early and Middle Pleistocene in China is listed in Table 1. We collected as many qualified sites as possible on the premise of ensuring the accuracy and reliability of the data. Here, we will analyze the chronological sequence and the possible distribution of these hominin settlements within the four areas mentioned above.

No.	Site	Age (Ma)	Dating Method	Loess–Paleosol Period	MIS	Homo (Species)	References
1	Shanshenmiaozui	1.77-1.05	PM	S24–L12	63–30		[110]
2	Shangshazui	1.7-1.6	PM	L24–S23	60-55		[111]
3	Putaoyuan	1.6-1.5	PM	S23–S21	55-50		[112]
4	Shigou	1.6	PM	S23-S22	55-50		[37]
5	Lanpo	1.6	PM	S23–S23	55-50		[113]
6	Majuangou 1–3	1.66-1.55	PM	L24–S22	58-53		[37,114]
7	Dachangliang	1.36	PM	S17	43		[115]
8	Xiaochangliang	1.36	PM	S17	43		[116]
9	Banshan	1.32	PM	S17	41		[117]
10	Nanshanbian	1.3	PM	S16	40		[118]
11	Feilang	1.2	PM	S13	36		[119]

Table 1. The main archaeological sites of the Early and Middle Pleistocene in China.

 Table 1. Cont.

No.	Site	Age (Ma)	Dating Method	Loess–Paleosol Period	MIS	Homo (Species)	References
12	Madigou	1.2	РМ	S13	36		[120]
13	Cenjiawan	1.1	PM	L12	32		[121]
14	Donggutuo	1.1	ESR	L12	32		[122]
15	Huojiadi	~1	PM	S11	28		[123]
16	Maliang	0.78	ESR	S7	19		[122]
17	Zhoukoudian locality-1	0.77; 0.55–0.3	²⁶ Al/ ¹⁰ Be; ESR/U	S7	19	H. erectus	[124]
18	Zhuwobao	~0.5	ESR	S5	13		[125]
19	Hougou	0.395	PM	S4	11		[126]
20	Dongpo	0.321	ESR	S3	9		[127]
21	Motianling	0.315	OSL	S3	9		[128]
22	Queergou	0.268	OSL	L3	8		[128]
23	Shangchen	2.12-1.26	PM	S27–S15	80–38		[129]
24	Gongwangling	1.63	PM	L24	57	H. erectus	[70]
25	Xihoudu	1.27;1.4	PM; ²⁶ Al/ ¹⁰ Be	S15	39		[130,131]
26	Longgangsi Locality 1–4	1.27-0.58	post-IR IRSL; PM	S15–S5	39–15		[132,133]
27	Meipu	~0.99–0.78	BS; PM	S9–S7	28-19	H. erectus	[134]
28	Yuelianghu	~0.99–0.82	PM; SC	S9–S8	28-21		[135]
29	Yunxian Man	0.89-0.71	PM	L9-S6	22–17	H. erectus	[136]
30	Guanmenyan	0.82-0.79	PM; SC	L8	21–19		[135]
31	Shangbaichuan	0.78	PM 20 July 10-	S7	19		[137]
32	Bailongdong Cave	0.76	²⁶ Al/ ¹⁰ Be	S7	18	H. erectus	[138]
33	Miaokou	0.7–0.6	PM; OSL	S7–S5	17–15		[139]
35	Chenjiawo	0.65	PM	L6	16	H. erectus	[37]
34	Liuwan	~0.6	OSL; PM	S5	15		[140]
36	Shuangshu	0.65-0.52	ESR	L6-S5	16–13		[141]
37	Qiaojiayao	0.62-0.6	OSL; PM	S5	15		[142]
38	Yaochangwan	0.58-0.47	TT-OSL; SC	S5–L5	15–12		[132]
39	Jiuchang	0.58-0.47	post-IR IRSL; PM	S5-L5	15–12		[36]
40	Luojiacun	0.58-0.47	post-IR, IRSL	S5-L5	15-12		[132]
41	Wujiagou	0.58-0.47	²⁶ Al/ ¹⁰ Be; PM	S5–L5	15-12		[36]
42	Pengjiahe	0.58-0.47	SC	S5-L5	15-12	TT ([132]
43 44	Longyadong Cave Jijiawan	0.41–0.26 0.4–0.1	TT-OSL OSL; post-IR IRSL;	S4–L3 S4–L2	11–8 11–5	H. erectus	[143] [144]
45	Maling 2A	0.39-0.22	PM OSL	S4-S2	11-7		[145]
16	0			1.0		Archaic H.	
46 47	Dali Man Zhoupo	0.27–0.26 0.25–0.18	post-IR IRSL TL	L3 S2–L2	8 8–6	sapiens	[146] [147]
48	Dingcun	0.21-0.16	U	S2-L2 S2-L2	7–6		[147]
49	Yujiashan	0.21-0.10	U	S2-L2 S2	7=0		[140]
50	Beiyao	0.2-0.07	OSL	S2-L2	, 7–4		[150]
51	Yuling Man	0.156	U	L2	6	Homo?	[150]
52	Renzidong cave	1.24–1.03; 2.5–2.2	ESR; PM	S15-S10	37–29		[152,153]
53	Qiliting Lower layer	0.94–0.89	PM	L9	25-22		[152,155]
00	Qiliting Upper layer	0.3-0.12	PM	S3–L2	8-5		[154]
54	Chenshan	0.82-0.13	ESR	S8-L2	21–6		[155]
55	Yangshan	0.73-0.4	ESR	L7–S4	18-11		[156]
56	Maozhushan	~0.6	ESR	S5	15		[157]
57	Heshangdun	0.5-0.13	PM	L5–L2	13–6		[158]
58	Fangniushan Layer 8	0.45-0.21	ESR	L5–S2	12–7		[159]
59	Hexian Man	0.412	ESR/U	S4	11	H. erectus	[64]
60	Chaoxian Man/Yinshan	0.36–0.31	U	L4–S3	10–9	Archaic H. sapiens	[160]
61	Nanjing Man	0.35; 0.62-0.58	ESR; U	L4	10	H. erectus	[66,161]
62	Hualong Cave	0.331-0.275	U	S3–L3	9-8	H. erectus	[162]
63	Lianhuadong Cave	0.3–0.1	U	S3–S1	8–5	Archaic H. sapiens?	[163]
64	Shilongtou layer 1	~0.28	U	L3	8	зиріспо:	[164]
	0 ,						

No.	Site	Age (Ma)	Dating Method	Loess–Paleosol Period	MIS	Homo (Species)	References
65	Longgupo	2.48-2.2	PM; ESR/U	L32–S29	98-84	Ape	[165]
66	Mohui Cave	1.7-1.3	ESR/U	L24–S16	60-40	H. erectus	[166,167]
67	Yuanmou Man	1.7; 1.54	PM; ²⁶ Al/ ¹⁰ Be	L24	60	H. erectus	[67,168]
68	Yangwu	0.8	40 Ar/ 39 Ar; SC	L8	20		[169]
69	Baigu	0.8	40 Ar/ 39 Ar; SC	L8	20		[169]
70	Fengshudao	0.8	40 Ar/ 39 Ar; SC	L8	20		[170]
71	Nanbanshan/Da Mei	0.8	40 Ar/ 39 Ar; SC	L8	20		[171]
72	Nalai	0.8	40 Ar/ 39 Ar; SC	L8	20		[172]
73	Baifeng	0.8	40 Ar/ 39 Ar; SC	L8	20		[173]
74	Gaolingpo Lower layer	0.8	40 Ar/ 39 Ar; SC	L8	20		[174]
75	Liuhuaishan	0.8	⁴⁰ Ar/ ³⁹ Ar; SC	L8	20	Archaic H.	[175]
76	Panlong Cave	>0.441	U	L5	12	sapiens	[176]
77	Baidu	0.4-0.3	SC	S4–S3	11–9		[177]
78	Yumi Cave	0.4-0.008	U	S4–S1	11–4		[178]
79	Panxiandadong Cave	0.3-0.12	OSL	S3–L2	8–5		[179]
80	Maba Man	~0.3	U	S3	8	Archaic H. sapiens	[69]
81	Zhangkou Cave	~0.3	U	S3	8	Archaic H. sapiens	[180]
82	Yanhui Cave	~0.24–0.21	U	S2	7	H. erectus	[181]
83	Xiaohui Cave	0.23-0.13	U	S2-L2	7–6	Archaic H. sapiens	[182]
84	Lingfeng Cave	~0.2	U	S2	7		[183]
85	Changyang Man	0.20-0.14	U	S2–L2	7–6	Archaic H. sapiens	[184]
86	Xinglong Cave	0.15-0.12	U	L2	6–5	1	[185]
87	Dongzhongyan	0.148	U	L2	6	Archaic H. sapiens	[186]
88	Ranjialukou	0.143	OSL	L2	6	,	[187]
89	Jiaojiedong	0.175	U	L2	6		[188]
90	Dayao	~0.43	OSL	L5	11–9		[189]
91	Jinniushan locality A	0.23-0.2	TL	S2	7	Archaic H. sapiens	[190]
92	Miaohoushan	~0.53	U	S5	13	Homo.?	[191]
93	Yiyuan Man	0.42-0.32; 0.64	ESR/U; ²⁶ Al/ ¹⁰ Be	L5-S3	11–9	H. erectus	[192,193]
94	Baishiya Cave	0.16	U	L2	6		[194]
95	Yangshang	0.22-0.1	OSL	S2-L2	7–5		[195]
				. 26 .	1/10p 26 4	1/1000 1 . 1 1	

Table 1. Cont.

Note: PM: paleomagnetism; ESR: electron spin resonance; ²⁶Al/¹⁰Be: ²⁶Al/¹⁰Be burial dating; ESR/U: the combined electron spin resonance and uranium series; U: uranium series or U-series; OSL: optically stimulated luminescence; post-IR IRSL: K-feldspar post-infrared and infrared stimulated luminescence; TT-OSL: thermally transferred optically stimulated luminescence; TL: thermoluminescence; BS: biostratigraphy; SC: stratigraphic correlation; MIS: marine isotope stage [8]. The corresponding loess–palaeosol periods were referenced by Ding et al. [33]. When multiple ages were present, the former was adopted for the analysis. Numbers (No.) 1–22 denote sites in NHW-ZKD, No. 23–51 denote sites in QMR, No. 52–64 denote sites in the lower reaches of YRV, and No. 65–88 denote sites in Southern China. The geographical coordinates and context (open-air or cave site) of the 95 sites can be obtained in the supplementary material (Table S1).

2.3.1. The Nihewan Basin

The Nihewan Basin, located on the eastern edge of the Loess Plateau at the junction with the Inner Mongolian Plateau at a latitude of about 40° N, is an important center of early human settlements in northern China [196]. The long and well-developed fluvial-lacustrine sediments (known as the Nihewan Formation) in the region are rich in excellently preserved Paleolithic sites from all stages of the Pleistocene, particularly in the Early Pleistocene [34,196]. The Early Pleistocene sites were characterized by a relatively complete chronological sequence and abundant small stone artifacts and are considered to be the birthplace of the traditional small tool industry in North China [196,197]. The main methods used for dating Early Pleistocene sites (before ~0.78 Ma) in the basin are paleomagnetism (PM) and electron spin resonance (ESR), which have resulted in a long-scale, largely continuous chronological sequence of sites from ~1.7–0.78 Ma, yet there is a significant chronological gap in the period of 1–0.8 Ma, e.g., [110–122]. The most widely accepted

age of hominin activity in the basin is about 1.7–1.6 Ma [114]. These early humans were probably hunter-gatherers who used simple Olduvai (Mode I) stone artifacts such as cores, flakes, etc. [198]. The number of Middle Pleistocene (~0.78–0.3 Ma) sites is relatively small, and most of them appeared in the late Middle Pleistocene and were dated by PM, ESR, and optically stimulated luminescence (OSL), e.g., [125–128]. During this period, the stone tool industry was still the traditional small stone tool industry in North China, but compared with the Early Pleistocene, changes in the characteristics of stone artifacts were mainly reflected in the wider selection of raw materials and the beginning of planning in the production [197].

The reason for the scarcity of Middle Pleistocene sites in the Nihewan Basin may be twofold: On the one hand, there are limitations in the application of dating methods [199]. Since most of the early sites in the region are buried in fluvial–lacustrine deposits, it is hard to apply the loess–paleosol sequence to define the chronology; and the U-series dating method cannot be used if no animal fossils are preserved in the Paleolithic sites of this period [40,199]. On the other hand, the environmental changes under the influence of the climate and the scarcity of resources may be one of the reasons that drove the early humans to abandon the region [36,37,40], since most of the Middle Pleistocene sites existed in the interglacial periods during which the paleosols were developed, e.g., [125–127]. It is noteworthy that there were hominin activities in the nearby Zhoukoudian area in Beijing during 0.77–0.30 Ma [124]. It is speculated that the gathering place of hominins in northern China may have shifted from the Nihewan Basin to the Zhoukoudian area during this period [39,40].

2.3.2. The QMR

Most Paleolithic sites in the QMR are buried in eolian deposits or river terrace deposits in intermountain basins, mainly in the Bahe River basin in the Northern QMR, the Hanjiang River basin in the Southern QMR, and the Nanluohe River basin in the Eastern QMR [36,132,200]. Since the Qinling Mountains hinder the majority of dust transportation from northwest to southeast China, there is a reduction in the deposition of loess in the QMR basins [35,201]. In comparison to the Loess Plateau, the loess deposits found in the QMR exhibit thinner layers, finer grain sizes, lower sedimentation rates, and a significantly reddish color [201,202]. However, it still maintains a correlation with the well-known Luochuan loess–paleosol sequence [200,201]. To date, more than 30 Paleolithic and hominin fossil sites or localities have been discovered in the Bahe River Valley of Lantian in North QMR [35,200]. Hundreds of Paleolithic sites or localities have been discovered in Hanzhong, Ankang, Yunxian, and Danjiangkou in the Hanjiang River Valley in the southern QMR [132,200]. In the Luonan basin of the East Qinling Mountains, more than 300 sites and localities have been discovered [198,202].

Over the past decade, our research team has made great progress in dating sites in the QMR and has dated dozens of sites by PM, 26 Al/ 10 Be, OSL, and U-series methods, providing a solid foundation for the establishment of a continuous chronological sequence of the early human evolution in the QMR, e.g., [36,132,139]. There are relatively few records of hominin activities in the QMR during the Early Pleistocene. The regional lithic assemblage belongs to the Oldowan (Mode I) lithic industry, and it is dominated by cores, flakes, choppers, and simple retouched flake tools in this period [200]. Representative openair sites include Gongwangling (~1.63 Ma) [70], Longgangsi Locality 3 (~1.2 Ma) [132,133], and the Yunxian Man Site (~0.9–0.7 Ma) [136]. In the Middle Pleistocene, the number of hominin sites in the QMR increased during ~0.78–0.5 Ma, e.g., [132,137–142]. During this period, the lithic assemblage was still relatively simple and dominated by large and small cores, flakes, and small retouched flake tools such as scrapers and points [200].

2.3.3. The Lower Reaches of the YRV

Paleolithic sites in the lower reaches of the YRV are concentrated in Jiangsu, Zhejiang, and Anhui provinces around 30° N. Although a large number of sites (such as the site

complex in the Shuiyangjiang River Basin in Anhui Province) have been continuously excavated in recent years [203], the number of sites with absolute chronological data is relatively small, totaling 13. The dating accuracy is low and controversial due to the use of palaeomagnetic dating, e.g., [154–156]. Most of the sites have a wide range of ages or intermittently span several climatic phases [40]. For example, the palaeomagnetic age of the Renzidong Cave based on the fauna indicates that the site is dated to 2.5–2.2 Ma [154], while the ESR age is about 1.24–1.03 Ma [155]. Therefore, the accuracy of the dates needs further investigation. There are numerous sites in this area dating from approximately 0.6–0.1 Ma, many of which contain hominin fossils that have been dated using U-series or ESR methods, including the Hexian Man site (~0.4 Ma), Chaoxian Man site (~0.36–0.31 Ma), Nanjing Man site (~0.35 Ma), and Hualong Cave (~0.3 Ma), e.g., [64,66,160–162].

2.3.4. The Southern China

Paleolithic sites in southern China are mostly cave sites, distributed between 22° N and 26° N and scattered from west to east in Yunnan, Guizhou, Guangxi, Guangdong, and other provinces [40]. The dating methods used for the Early Pleistocene sites are mainly PM, ESR/U, and ²⁶Al/¹⁰Be [165–168]. Representative sites from this period include Longgupo (2.48–2.2 Ma), Yuanmou Man (~1.7 Ma), and Mohui Cave (1.7–1.3 Ma) [165–168]. Early Pleistocene sites before 1.7 Ma may not be Homo fossil sites [165]. There is a relatively long gap between ~1.7 Ma and ~0.4 Ma, with most sites dating from the end of the Middle Pleistocene to the Late Pleistocene, e.g., [176–187]. Numerous Middle Pleistocene sites in South China were dated by the U-series, primarily due to the exceptional preservation of animal fossils in cave deposits, e.g., [69,176,180–182,184,186]. Additionally, OSL dating has also been used for dating some Middle Pleistocene sites, e.g., [179,187].

It is noteworthy that a large number of Paleolithic sites have been found in the Bose Basin and the nearby small basins in Guangxi Province. Considering that only Yangwu, Baigu, Fengshudao, Damei, and other sites have reported absolute dates [169–175], the chronological framework presented here does not encompass all sites. Most of the Paleolithic sites in the Bose Basin are buried in the laterite fluvial deposits on terrace 4 (T4) of the Youjiang River [169]. Many sites contain handaxes (bifacial large cutting tools, LCTs) and have similar characteristics to stone artifacts that often coexist with Australasian tektites, e.g., [169–171]. According to the ⁴⁰Ar/³⁹Ar dating of the tektites and stratigraphic correlation, these sites can be dated to around 0.8 Ma, e.g., [169–175]. However, there were few sites before and after this period, which may be attributed to the climatic conditions in this region [40]. The warm climate and abundant rainfall often lead to substantial erosion of the sedimentary deposits, which will hinder the effectiveness of paleomagnetism, stratigraphic correlation, and other dating methods for the Early Pleistocene sites [199].

3. Results

Spatio-Temporal Variations of Hominin Activity

To investigate the spatial-temporal variations of hominin activity within long-term climatic oscillations, we incorporated the chronology of these sites into the framework of the marine oxygen isotopes and the loess–palaeosol sequence (Table 1). Variations in the content of benthic foraminiferal ¹⁸O in deep-sea sediments provide a perfect proxy for global climate fluctuations [8]. Higher oxygen isotope values represent the cold glacial periods, while lower values represent the warmer interglacial periods. The typical loess–paleosol sequence in central China is a high-quality record for understanding the variability of the East Asian monsoon and the glacial–interglacial cycles [33]. During the glacial period, the EAWM transported large amounts of dust, which was deposited on the Loess Plateau to form the loess (L) layer. During the interglacial period, the dust input decreased, and the EASM brought abundant rainfall, contributing to the formation of the paleosol (S) layer. For the past 1.8 Ma, the loess–paleosol record can be well correlated with the marine record [33].

The 95 archaeological sites discussed in this paper are not all buried in loess–paleosol strata, but they are mostly located in monsoonal China (Figure 1). Therefore, the loess–paleosol stratigraphic sequences can provide a chronological and environmental benchmark for hominin evolution [40]. The variation in the number of sites in the four early human gathering areas across the loess–palaeosol climatic phases (~1.8–0.2 Ma, S25–S2) is shown in Figure 2. According to marine and Chinese Loess Plateau records, climatic changes occurred with an average frequency of 41 kyr during the Early Pleistocene. These shifts were generally less intense compared to the Middle Pleistocene period when the dominant cycle of 100 kyr emerged after ~0.7 Ma [8,33,89].

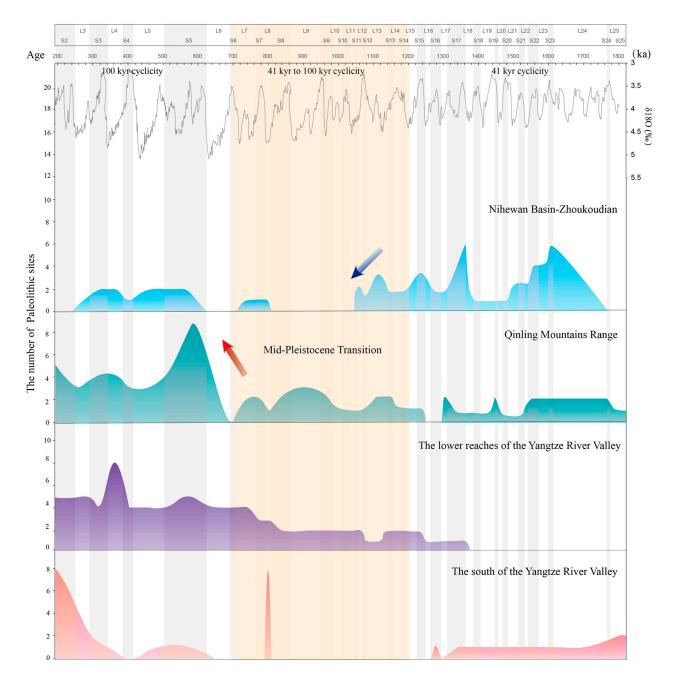


Figure 2. The tendencies of the number of Paleolithic sites in four early human gathering areas of China during the Early and Middle Pleistocene. Note: These four areas include Nihewan Basin-Zhoukoudian, Qinling Mountains Range, the lower reaches of the Yangtze River Valley, and the south of the Yangtze River Valley. We highlight the Mid-Pleistocene Transition with an orange vertical bar. The chronological data for all these sites are shown in Table 1.

In the Early Pleistocene, sites in NHW-ZKD occur continuously during the S24–S11 phase (MIS 63–28), with an obvious increase in numbers during the S23 interglacial phase (MIS 55). There are only a few sites in the QMR and even fewer sites in the lower Yangtze River Valley and Southern China. During the MPT, there was a decrease in the number of sites located in Northern China compared to earlier periods, and even a gap was observed during the L11–S8 phase (MIS 31–21). The number of sites in the QMR stabilizes at a low level, indicating continuity of human occupation. The number of sites in the lower reaches of the Yangtze River Valley remains relatively low but shows a gradual upward trend. Sites in southern China are mainly dated at about 0.8 Ma, e.g., [169–175], corresponding to the L8 glacial period (MIS 20) [8,33]. By the end of the MPT, the number of sites in NHW-ZKD was significantly lower compared with the early Pleistocene. During the MBE (~0.5–0.3 Ma), the site number of QMR showed an obvious increase, with a peak during the S5 interglacial period (MIS 15–13) [36,132,142]. Sites in the lower reaches of YRV are continuously present in the S15–L2 phase (MIS 37–5) [64,66,152–164], with a fluctuating upward trend in numbers. The number of sites in southern China increases to a greater extent during the S4-L2 phase (MIS 11-5) [69,177-187].

The spatial-temporal distribution of Paleolithic sites in the four early human gathering areas revealed that hominin activity was probably concentrated in northern China during the S24–S23 phase (MIS 63–55, ~1.7–1.6 Ma) [37,110–113]. It seems that the climate change during MPT (~1.2–0.7 Ma, S14–S6) significantly reduced the intensity of hominin activity in northern China, did not significantly change the intensity of hominin activity in QMR, and slightly increased the intensity of hominin activity in the lower reaches of the YRV and southern China [36,40]. Since about 0.6 Ma, the number of sites in the four regions has all increased, especially in the QMR and the lower reaches of the YRV, indicating that the intensity of hominin activities in the central and southern parts of China increased and probably tended to expand due to the warmer interglacial periods caused by MBE [38].

In summary, the number of early human sites in China increased significantly in the late Middle Pleistocene compared with earlier periods, indicating an overall increase in the intensity of hominin activity in all four regions. We deduced that the area with increased intensity of hominin activity gradually shifted southwards over time, as evidenced by the stepwise increase in the number of sites in southern China during the late Middle Pleistocene [37–40]. Given the limited number of sites with precise dates and the poor preservation of sites in certain areas, our preliminary findings aim to capture a general trend in the spatio-temporal variation of hominin activity. Our findings align with the conclusions drawn in previous investigations, e.g., [37–40]. Therefore, we cautiously speculate that northern China was no longer suitable for consistent hominin occupation due to the long-term climatic fluctuations, especially during the MPT. Early humans were forced to migrate to the more hospitable South.

4. Discussion

4.1. The Climate-Evolution Hypothesis

In Africa, numerous hypotheses have been proposed to clarify the link between climate change and hominin origin and evolution, such as the savannah hypothesis [16], the turnover pulse hypothesis [17], the variability selection hypothesis [18], the pulsed climate variability hypothesis [20], the accumulated plasticity hypothesis [21], the heterogeneity hypothesis [23], etc. Most of them attribute the environmental factors to extreme hydroclimate (wet and dry phases) and habitat heterogeneity [203,204]. An increasing number of hypotheses have emphasized the significance of orbital-scale climate oscillations, particularly during periods of high climate variability, e.g., [22,24]. It was suggested that climate change, whether long term or high frequency, influenced hominin evolution through its impact on the available resources in terrestrial ecosystems [2,205–207].

Early human survival in Europe was also strongly constrained by climatic conditions [25]. The Middle Pleistocene's frequent climatic fluctuations and glacial–interglacial effects led to a habitat-tracking movement referred to as "ebb and flow" [26], which means populations in northern Europe periodically retreated to refuges in the south and expanded northwards again when environmental conditions improved [26]. Another "source and sink" model, proposed by Dennell et al., suggests that the "source" populations were in southern and south-eastern Europe, where the refugia allowed some populations to survive the glacial period [27]. The "sink" populations are in central and northern Europe, which were suitable for occupation only during the warm interglacial period. When environmental conditions deteriorated, many "sink" populations went extinct and/or retreated to southern refuges, where they mixed with local groups. Sink populations often relied on "source" populations for replenishment. This model explains the variable morphology of the Middle Pleistocene hominins in Europe [27,28]. The changes in the type, availability, and productivity of plant and animal resources were inferred to be the primary cause of population dynamics [27].

4.2. The Migration and Dispersal of Early Humans in China

Due to special latitudinal and topographic features, the occupation and movement of early humans in China were different from those in Africa and Europe. During the Pleistocene, much of the area in the east QMR was flat and likely formed a migration corridor for animals [55]. In the glacial period, open-steppe dwelling species and cold-adapted fauna migrated southward, even into the south of the QMR. During the interglacial period, species adapted to warm and wet conditions were capable of expanding their geographical ranges and enduring for extended periods in northern regions [57,208]. Similarly, hominins moved back and forth between the north and south of China [56]. One corridor over the Qinling Mountains led them to cross the mountains along low-lying river valleys. Another corridor skirts the QMR, allowing hominins and other mammals to move into the more open and flatter eastern region [56].

Recent developments in the population dynamics of early humans in China have been well supported by solid evidence. According to Bae et al.'s review of human fossils, *Homo* erectus occupied the region between the Yangtze and Yellow Rivers during the Middle Pleistocene [39]. As the climate became warmer by the end of the Middle Pleistocene, archaic *Homo sapiens* started to migrate northward [39]. When assessing the applicability of the "source and sink" model to Asia, Martinón-Torres et al. claimed that much of central and west Asia as well as the steppes of northern China were uninhabitable during the cold period of the late Middle Pleistocene, and North China may act as a "sink" for the hominin population [209]. In line with Sun et al.'s research [36], the southern Qinling Mountains may have served as a refuge during the glacial period and a source area for continuing human settlements [36]. This theory was backed up by further studies, e.g., [210,211]. Based on Yang et al.'s investigation, the climatic fluctuations during the MPT probably led to a southward migration of northern hominins [37,38]. In terms of northward dispersal, Zhu reported that early humans expanded from low latitudes, such as the subtropical Yuanmou and Bose Basin, through middle latitudes to high northern latitudes like the Nihewan Basin [32]. The LCTs that initially emerged at lower latitudes and then spread northward may also be a sign of the northward dispersal of early humans [37,212,213].

According to the above studies and our chronological record (Table 1 and Figure 2) [32, 36–40,56,57,209], we assume that the population dynamics of early humans in China throughout the Pleistocene manifested as follows (Figure 3). During the cold and dry glacial periods, hominins living in northern China left their original habitats and migrated southwards, surviving in the refuges in southern China, e.g., [36,37]. A few hominins may also adapt to the harsh environment and continue occupying the northern area, e.g., [120,196]. During the warm and wet interglacial period, hominins living in southern China expanded and gradually occupied habitats northwards. In brief, the early human settlement in China underwent a cyclical process of regional contraction and expansion, abandonment and recolonization, isolation, and integration [214].

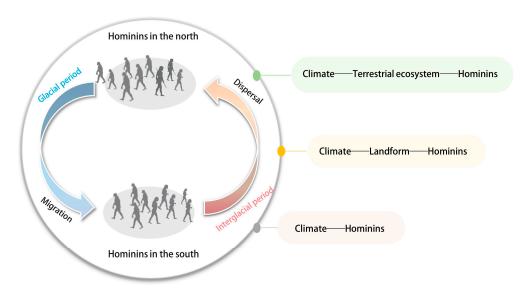


Figure 3. The migration and dispersal pattern of early humans in China and the potential driving mechanisms.

To be more specific, the QMR in central China was not an insurmountable barrier and did not impede the cultural exchanges between populations during the migration [36]. The QMR had mountains, valleys, intermountain basins, and river terraces as well as relatively abundant resources [200], serving as refugia for hominins that migrated between the southern and northern regions [36]. It is likely to be an important area connecting the Nihewan Basin, the lower reaches of the YRV, and southern China [135]. Dennell et al. also noted that the Yangtze River Valley may provide refugia for southern populations unable to occupy the north [215]. This bidirectional population movement was recorded in the demographic history of China in the last glacial cycle and supported by the analysis of ancient DNA [48,215]. Strategies combined with continuity and flexibility may characterize the response of most societies to climate change [216]. Note that the movement pattern is probably built over multiple climatic cycles. In other words, the brief duration of a single glacial–interglacial climate cycle may not significantly impact evolutionary history [217]. However, what is the driving mechanism behind this phenomenon? Here, we offer a preliminary explanation to clarify the lessons from history (Figure 3).

4.3. Potential Driving Mechanisms of Population Dynamics in China4.3.1. Climate–Terrestrial Ecosystem–Hominins

The first explanation is that climate influenced the migration and dispersal of hominins by affecting plant and animal resources in terrestrial ecosystems, e.g., [27,36,207]. We believe that this driving mechanism is the most fundamental one, which can be summarized as "climate–terrestrial ecosystem–hominins". Prior to the advent of agricultural societies, hominins predominantly adopted a hunter-gatherer lifestyle, heavily relying on the available resources within terrestrial ecosystems, which constituted their primary habitats [218]. Early humans in China were no exception. During the Pleistocene, the fluctuating climatic cycles gave rise to diverse terrestrial ecosystems with different flora and fauna between north and south China [56,57], providing the basic environmental context for the local hunter-gatherer groups of *Homo erectus* and archaic *Homo sapiens* [31,37,38].

The quality of habitats is one of the most important factors in determining the migration of hunter-gatherers [219,220]. By altering available resources in terrestrial ecosystems, climate change affects both the size and geographic distribution of hunter-gatherer populations [219,221], which could be reflected in both individual and long-timescale climatic cycles. During the interglacial period, the EASM intensified and migrated northward, resulting in increased precipitation, accelerated soil development, increased vegetation cover, and more hospitable habitats in central and northern China. On the contrary, during the glacial period, the EASM exhibited a weakened intensity and shifted towards southern latitudes. Consequently, the regional climate experienced arid and cold conditions, leading to an expansion of inhospitable habitats [87,211]. During the MPT, many regional records show a noticeable drying trend in inland Asia, with forest degradation and the expansion of grasslands and deserts in northern China, e.g., [222–224]. The total number of large mammalian species in North China decreased substantially during this period [224]. The original grassland mammalian fauna, e.g., *Equus sanmenniensis, Sus lydekkeri, Paracamelus gigas,* and *Cervus grayi,* remained the principal species during the MPT and adapted to the grazing and open habitats, while most of the carnivores of the Early Pleistocene, e.g., *Megantereon and Homotherium,* did not survive the MPT [224].

Forests have the highest species diversity among terrestrial ecosystems and are rich in plant foods, such as easily digestible leaves, bark, nuts, and fruits [224,225]. In contrast, grasslands provide a relatively limited food source for mammals, mainly stems and leaves that are difficult to chew and digest [224]. Take the Nihewan Basin as an example: The regional vegetation changed stepwise from the warm-temperate and temperate forests to the mixed forests and grassland [224], which led to the extinction of over 50% of the Early Pleistocene large mammals in North China and the southward movement of mammals [37,224,226]. It is suggested that Homo erectus tended to be large-prey hunters, e.g., [227–229]. At high latitudes, hunter-gatherer groups with low population densities are more dependent on animal-based foods [230]. Hunting and feeding on animals are vital to the overwintering of Nihewan hominins, e.g., [114,119]. The coexistence of faunal fossils with Paleolithic sites indicated that Nihewan hominins hunted and ate large herbivorous animals e.g., [110,114,119]. For instance, mammalian skeletal remains discovered at the Majuangou site exhibit distinct evidence of tool-induced damage, indicating that local hominins had already incorporated animal tissues into their diet by around 1.66 Ma [114]. Due to the impact of climate change, the Nihewan hominins would experience a scarcity of plant and animal resources, which may prompt the migration of some hominins toward southern regions [37].

In the QMR, ecological environments also changed in response to the glacial–interglacial cycles. However, there were always suitable habitats, even during glacial periods [36]. For example, Zhang et al. found that patches of woody vegetation persisted at the Longyadong Cave site in the Luonan Basin from 400–300 ka, which may provide diverse food resources for hominins surviving under climatic fluctuations [231]. Changes in terrestrial ecosystem structure and resource availability can be measured by vegetation productivity, which includes gross primary productivity (GPP) and net primary productivity (NPP) [36,232]. The reconstruction of GPP in QMR during the last glacial cycles suggested that the decrease in vegetation productivity was synchronized with a dramatic decrease in hominin activity [36].

Compared to the north, climatic fluctuations had relatively little impact on biodiversity in the YRV and South China, e.g., [233–235]. During the Pleistocene, the vegetation of the YRV was dominated by subtropical forests, and most of the large mammals were typical members of the "*Ailuropoda-Stegodon*" fauna, which included the giant panda, gibbons, orangutans, and the giant extinct ape *Gigantopithecus*, e.g., [234,235]. Generally, the number and abundance of edible plant species in low-latitude regions exceed those in high-latitude regions [55,56]. The exploitation of plant resources by early humans in southern China is also highlighted by some scholars [236,237]. Recently, Li et al. employed ecological modeling to analogize the paleoenvironment of the subtropical forests in Bose Basin [238]. They found that even during the extremely cold Last Glacial Maximum, the growing season of the vegetation still lasted for 11–12 months, indicating the area probably offered more stable and abundant plant resources for the LCT population (~0.8 Ma) [238].

4.3.2. Climate-Landform-Hominins

The second driving force behind early human migration may be the climate-induced earth surface processes, known as "Climate–Landform–Hominins". The fluctuating mon-

soon climate was a fundamental driver of the Earth's surface processes in East Asia [35]. In the loess–desert transition region of northern China, the movement of dunes in response to the EASM led directly to the occupation and abandonment of early human settlements [35,239,240]. Additionally, multilevel terraces were developed along many rivers in central and southern China in the Quaternary. Early human remains are widely distributed on these river terraces, such as the Hanjiang River, Nanluohe River, and Bahe River basins around the Qinling Mountains [200], the Youjiang River Basin in Southern China [169], etc. During the Pleistocene, tectonic uplift in these areas was relatively small, and the formation of river terraces was mainly regulated by the monsoon climate [241–243]. Increased climate fluctuations and monsoon precipitation during glacier–interglacial periods contributed to river erosion [244]. For the terraces of climatic origin, the depositional process occurs mainly during the glacial period, and downcutting occurs during the transition period between the glacial and interglacial periods [244,245]. We deduced that these river terraces may encourage hominin settlements.

4.3.3. Climate-Hominins

The direct effect of climate on hominins may also play a role in this story. The key factor lies in understanding the cold resistance of hominins [215]. There is no denying that hominin occupation in northern China usually occurred during warm and humid interglacial periods, e.g., [98,189]. Warm clothing, storable food, and the use of fire were important conditions for over-wintering [246]. The continuous occupation of northern latitudes by hominins was often accompanied by a variety of adaptive behaviors, such as the innovation of lithic technology in Nihewan Basin, e.g., [120,196,247], the emergence of Acheulean technology in Qinling Mountains [200] and traces of fire use at Zhoukoudian Locality [248,249]. In modern society, climatic conditions and other climate-related environmental factors play a crucial role in determining the livability of urban areas [250]. The most livable cities in China are mainly located in the south, such as Sanya in Hainan Province, Kunming in Yunnan Province, Xiamen in Fujian Province, and Zhuhai in Guangdong Province [251]. The preference for warm climates may be related to the genetic evolution of different hominin lineages [252,253].

According to the latest report, our Homo species favored areas with higher ecosystem diversity to seek abundant and diverse food [46]. We suggest that the movement pattern of early humans in China was essentially driven by the pursuit of subsistence resources [27,36,207], which was largely constrained by ecological factors in terrestrial ecosystems [254,255]. The main driving mechanism of the north–south migration and expansion of early humans in China is illustrated in Figure 4. At much lower latitudes, the southern region has a relatively warm and humid climate, a higher GPP, and abundant and diverse flora and fauna. It became both glacial refugia and an attraction for continuous hominin settlements. When climatic conditions ameliorated, the southern populations expanded, and some reoccupied the north. The preference for warm environments among hominins may be a biological factor. Additionally, the expansion of northern deserts and the formation of river terraces also played a role in the migration and dispersal of hominin populations.

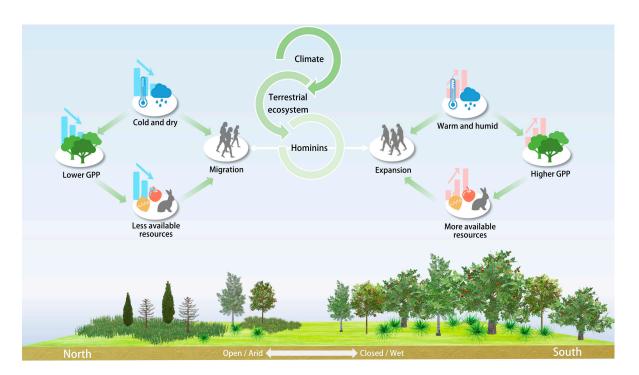


Figure 4. Main driving mechanisms of north–south migration and expansion of early humans in China. Note: Gross primary productivity (GPP) denotes the initial influx of energy and matter into terrestrial ecosystems. Higher GPP values indicate higher vegetation productivity and vice versa.

5. Conclusions

By combining paleoclimatic, chronological, and archaeological records, we hypothesized that the region of increased hominin activity in China gradually shifted southward during long-term glacial-interglacial climatic changes. The movement pattern of early humans in China may have been characterized by the southward migration during the cold/dry glacial period and the northward dispersal during the warm/humid interglacial period. The general trend of the population dynamics indicated that an adaptive strategy combined with continuity and flexibility against long-term climate change might have been adopted by Chinese hominins.

Among all the possible driving factors, the availability of resources in the terrestrial ecosystem was probably the most important one, whereas the landform and the cold resistance may play a subordinate role in shaping hominin evolution. Our findings are preliminary due to the limited number of Early to Middle Pleistocene sites with numerical dates. The knowledge about the population dynamics of Chinese hominins still needs to be refined by multidisciplinary studies, especially high-quality palaeoenvironmental and chronological datasets.

Supplementary Materials: The following supporting information can be downloaded at: https://www.mdpi.com/article/10.3390/land12091683/s1, Table S1: Specific data for the 95 archaeological sites.

Author Contributions: Conceptualization, X.S. and Z.Q.; data analysis, Z.Q.; writing—original draft preparation, Z.Q.; visualization, Z.Q.; writing—review and editing, X.S.; project administration, X.S. All authors have read and agreed to the published version of the manuscript.

Funding: This research was supported by the National Natural Science Foundation of China (Grant No. 41972185).

Data Availability Statement: The data used to support the findings of this study are available upon request.

Acknowledgments: We thank Lu Ying for her generous help in sorting out the previous data and designing Figure 2. We are sincerely grateful to editors and referees for their valuable comments and suggestions.

Conflicts of Interest: The authors declare no conflict of interest.

References

- 1. Behrensmeyer, A.K. Climate Change and Human Evolution. *Science* 2006, 311, 476–478. [CrossRef] [PubMed]
- 2. DeMenocal, P.B. Climate and Human Evolution. Science 2011, 331, 540–542. [CrossRef] [PubMed]
- 3. Potts, R. Hominin evolution in settings of strong environmental variability. Quat. Sci. Rev. 2013, 73, 1–13. [CrossRef]
- 4. Leinen, M.; Heath, G.R. Sedimentary indicators of atmospheric activity in the northern hemisphere during the cenozoic. *Palaeogeogr. Palaeoclimatol. Palaeoecol.* **1981**, *36*, 1–21. [CrossRef]
- 5. Ruddiman, W.F.; Raymo, M.E.; Martinson, D.G.; Clement, B.M.; Backman, J. Pleistocene evolution: Northern hemisphere ice sheets and North Atlantic Ocean. *Paleoceanography* **1989**, *4*, 353–412. [CrossRef]
- 6. Bailey, I.; Foster, G.L.; Wilson, P.A.; Jovane, L.; Storey, C.D.; Trueman, C.N.; Becker, J. Flux and provenance of ice-rafted debris in the earliest Pleistocene sub-polar North Atlantic Ocean comparable to the last glacial maximum. *Earth Planet. Sci. Lett.* **2012**, 341–344, 222–233. [CrossRef]
- Clark, P.U.; Alley, R.B.; Pollard, D. Northern Hemisphere Ice-Sheet Influences on Global Climate Change. *Science* 1999, 286, 1104–1111. [CrossRef]
- Lisiecki, L.E.; Raymo, M.E. A Pliocene-Pleistocene stack of 57 globally distributed benthic δ¹⁸O records. *Paleoceanography* 2005, 20, PA1003. [CrossRef]
- 9. Dennell, R. Human migration and occupation of Eurasia. *Episodes* 2008, 31, 207–210. [CrossRef]
- 10. van der Made, J. Biogeography and climatic change as a context to human dispersal out of Africa and within Eurasia. *Quat. Sci. Rev.* 2011, 30, 1353–1367. [CrossRef]
- 11. DeMenocal, P.B.; Stringer, C. Climate and the peopling of the world. *Nature* 2016, 538, 49–50. [CrossRef]
- 12. Compton, J.S. Pleistocene sea-level fluctuations and human evolution on the southern coastal plain of South Africa. *Quat. Sci. Rev.* **2011**, *30*, 506–527. [CrossRef]
- 13. Groucutt, H.S.; White, T.S.; Scerri, E.M.L.; Andrieux, E.; Clark-Wilson, R.; Breeze, P.S.; Armitage, S.J.; Stewart, M.; Drake, N.; Louys, J.; et al. Multiple hominin dispersals into Southwest Asia over the past 400,000 years. *Nature* **2021**, 597, 376–380. [CrossRef]
- 14. d'Alpoim Guedes, J.A.; Crabtree, S.A.; Bocinsky, R.K.; Kohler, T.A. Twenty-first century approaches to ancient problems: Climate and society. *Proc. Natl. Acad. Sci. USA* **2016**, *113*, 14483–14491. [CrossRef]
- Yu, Y.; He, F.; Vavrus, S.J.; Johnson, A.; Wu, H.; Zhang, W.; Yin, Q.; Ge, J.; Deng, C.; Petraglia, M.D.; et al. Climatic factors and human population changes in Eurasia between the Last Glacial Maximum and the early Holocene. *Glob. Planet. Change* 2023, 221, 104054. [CrossRef]
- 16. Dart, R.A. Australopithecus africanus The Man-Ape of South Africa. Nature 1925, 115, 195–199. [CrossRef]
- 17. Elisabeth, S.V. Turnover-pulses, the Red Queen, and related topics. Am. J. Sci. 1993, 293, 418. [CrossRef]
- 18. Potts, R. Variability selection in hominid evolution. Evol. Anthropol. 1998, 7, 81–96. [CrossRef]
- 19. Potts, R. Environmental hypotheses of hominin evolution. Am. J. Phys. Anthropol. 1998, 107, 93–136. [CrossRef]
- 20. Maslin, M.A.; Brierley, C.M.; Milner, A.M.; Shultz, S.; Trauth, M.H.; Wilson, K.E. East African climate pulses and early human evolution. *Quat. Sci. Rev.* 2014, 101, 1–17. [CrossRef]
- Grove, M.; Lamb, H.; Roberts, H.; Davies, S.; Marshall, M.; Bates, R.; Huws, D. Climatic variability, plasticity, and dispersal: A case study from Lake Tana, Ethiopia. J. Hum. Evol. 2015, 87, 32–47. [CrossRef] [PubMed]
- Lupien, R.L.; Russell, J.M.; Grove, M.; Beck, C.C.; Feibel, C.S.; Cohen, A.S. Abrupt climate change and its influences on hominin evolution during the early Pleistocene in the Turkana Basin, Kenya. *Quat. Sci. Rev.* 2020, 245, 106531. [CrossRef]
- 23. Mercader, J.; Akuku, P.; Boivin, N.; Bugumba, R.; Bushozi, P.; Camacho, A.; Carter, T.; Clarke, S.; Cueva-Temprana, A.; Durkin, P.; et al. Earliest Olduvai hominins exploited unstable environments~ 2 million years ago. *Nat. Commun.* **2021**, *12*, 3. [CrossRef]
- Lupien, R.L.; Russell, J.M.; Pearson, E.J.; Castañeda, I.S.; Asrat, A.; Foerster, V.; Lamb, H.F.; Roberts, H.M.; Schäbitz, F.; Trauth, M.H.; et al. Orbital controls on eastern African hydroclimate in the Pleistocene. *Sci. Rep.* 2022, *12*, 3170. [CrossRef] [PubMed]
- Agustí, J.; Blain, H.; Cuenca-Bescós, G.; Bailon, S. Climate forcing of first hominid dispersal in Western Europe. J. Hum. Evol. 2009, 57, 815–821. [CrossRef] [PubMed]
- Hublin, J.; Roebroeks, W. Ebb and flow or regional extinctions? On the character of Neandertal occupation of northern environments. *Comptes Rendus Palevol* 2009, *8*, 503–509. [CrossRef]
- Dennell, R.W.; Martinón-Torres, M.; Bermúdez De Castro, J.M. Hominin variability, climatic instability and population demography in Middle Pleistocene Europe. *Quat. Sci. Rev.* 2011, 30, 1511–1524. [CrossRef]
- MacDonald, K.; Martinón-Torres, M.; Dennell, R.W.; Bermúdez De Castro, J.M. Discontinuity in the record for hominin occupation in south-western Europe: Implications for occupation of the middle latitudes of Europe. *Quat. Int.* 2012, 271, 84–97. [CrossRef]
- Ranov, V. The 'loessic palaeolithic' in South Tadjikistan, central Asia: Its industries, chronology and correlation. *Quat. Sci. Rev.* 1995, 14, 731–745. [CrossRef]
- 30. Dennell, R.; Roebroeks, W. An Asian perspective on early human dispersal from Africa. Nature 2005, 438, 1099–1104. [CrossRef]

- 31. Wu, X. Recent research progress and popular issues on Chinese human evolution. Sci. Bull. 2018, 63, 2148–2155. [CrossRef]
- 32. Zhu, R. Early Humans in East Asia: Insights into Climatic Influence on Human Evolution. In Proceedings of the EGU General Assembly, online, 19–30 April 2021.
- Ding, Z.L.; Derbyshire, E.; Yang, S.L.; Yu, Z.W.; Xiong, S.F.; Liu, T.S. Stacked 2.6-Ma grain size record from the Chinese loess based on five sections and correlation with the deep-sea δ¹⁸ O record. *Paleoceanography* 2002, 17, 5–21. [CrossRef]
- 34. Deng, C.; Hao, Q.; Guo, Z.; Zhu, R. Quaternary integrative stratigraphy and timescale of China. *Sci. China Earth Sci.* **2019**, *62*, 324–348. [CrossRef]
- 35. Lu, H.; Zhuo, H.; Zhang, W.; Wang, S.; Zhang, H.; Sun, X.; Jia, X.; Xu, Z.; Wang, X. Earth surface processes and their effects on human behavior in monsoonal China during the Pleistocene-Holocene epochs. *J. Geogr. Sci.* 2017, 27, 1311–1324. [CrossRef]
- 36. Sun, X.; Lu, H.; Wang, S.; Xu, X.; Zeng, Q.; Lu, X.; Lu, C.; Zhang, W.; Zhang, X.; Dennell, R. Hominin distribution in glacialinterglacial environmental changes in the Qinling Mountains range, central China. *Quat. Sci. Rev.* **2018**, *198*, 37–55. [CrossRef]
- 37. Yang, S.; Yue, J.; Zhou, X.; Storozum, M.; Huan, F.; Deng, C.; Petraglia, M.D. Hominin site distributions and behaviours across the Mid-Pleistocene climate transition in China. *Quat. Sci. Rev.* **2020**, *248*, 106614. [CrossRef]
- Yang, S.; Pei, S.; Deng, C. Human evolution of the Early and Middle Pleistocene in China and its relationship with climatic conditions. *Acta Anthropol. Sin.* 2021, 40, 436–453, (In Chinese with English abstract).
- Bae, C.J.; Li, F.; Cheng, L.; Wang, W.; Hong, H. Hominin distribution and density patterns in Pleistocene China: Climatic influences. *Palaeogeogr. Palaeoclimatol. Palaeoecol.* 2018, 512, 118–131. [CrossRef]
- 40. Lu, Y.; Sun, X.; Wang, S.; Lu, H. Chronology of lithic artifact sites and hominin distribution from Early to Middle Pleistocene in China. *Acta Anthropol. Sin.* **2021**, *40*, 411–426, (In Chinese with English abstract).
- 41. Bowler, D.E.; Benton, T.G. Causes and consequences of animal dispersal strategies: Relating individual behaviour to spatial dynamics. *Biol. Rev.* 2005, *80*, 205–225. [CrossRef]
- 42. Dytham, C. Evolved dispersal strategies at range margins. Proc. R. Soc. B 2009, 276, 1407–1413. [CrossRef]
- Timmermann, A.; Friedrich, T. Late Pleistocene climate drivers of early human migration. *Nature* 2016, 538, 92–95. [CrossRef]
 [PubMed]
- Hawks, J.; Hunley, K.; Lee, S.; Wolpoff, M. Population Bottlenecks and Pleistocene Human Evolution. *Mol. Biol. Evol.* 2000, 17, 2–22. [CrossRef] [PubMed]
- 45. Tallavaara, M.; Luoto, M.; Korhonen, N.; Järvinen, H.; Seppä, H. Human population dynamics in Europe over the Last Glacial Maximum. *Proc. Natl. Acad. Sci. USA* **2015**, *112*, 8232–8237. [CrossRef] [PubMed]
- 46. Zeller, E.; Timmermann, A.; Yun, K.; Raia, P.; Stein, K.; Ruan, J. Human adaptation to diverse biomes over the past 3 million years. *Science* 2023, 380, 604–608. [CrossRef]
- 47. Matisoo-Smith, E. Ancient DNA and the human settlement of the Pacific: A review. J. Hum. Evol. 2015, 79, 93–104. [CrossRef]
- Zhang, M.; Fu, Q. Human evolutionary history in Eastern Eurasia using insights from ancient DNA. *Curr. Opin. Genet. Dev.* 2020, 62, 78–84. [CrossRef]
- 49. Dennell, R. Hominid Dispersals and Asian Biogeography during the Lower and Early Middle Pleistocene, c. 2.0-0.5 Mya. *Asian Perspect.* **2004**, *43*, 205–226. [CrossRef]
- Sun, X.; Wang, P. How old is the Asian monsoon system?—Palaeobotanical records from China. Palaeogeogr. Palaeoclimatol. Palaeoecol. 2005, 222, 181–222. [CrossRef]
- 51. Liu, T.; Ding, Z. Chinese loess and the paleomonsoon. *Annu. Rev. Earth Planet. Sci.* **1998**, 26, 111–145. [CrossRef]
- 52. An, Z. The history and variability of the East Asian paleomonsoon climate. Quat. Sci. Rev. 2000, 19, 171–187. [CrossRef]
- 53. Sun, Y.; Kutzbach, J.; An, Z.; Clemens, S.; Liu, Z.; Liu, W.; Liu, X.; Shi, Z.; Zheng, W.; Liang, L.; et al. Astronomical and glacial forcing of East Asian summer monsoon variability. *Quat. Sci. Rev.* **2015**, *115*, 132–142. [CrossRef]
- 54. Lu, H.; Huissteden, K.V.; An, Z.; Nugteren, G.; Vandenberghe, J. East Asia winter monsoon variations on a millennial time-scale before the last glacial-interglacial cycle. *J. Quat Sci* **1999**, *14*, 101–110. [CrossRef]
- 55. Xie, Y.; MacKinnon, J.; Li, D. Study on biogeographical divisions of China. Biodivers. Conserv. 2004, 13, 1391–1417. [CrossRef]
- Norton, C.J.; Jin, C.; Wang, Y.; Zhang, Y. Rethinking the Palearctic-Oriental Biogeographic Boundary in Quaternary China. In Asian Paleoanthropology: From Africa to China and Beyond; Norton, C.J., Braun, D.R., Eds.; Springer: Dordrecht, The Netherlands, 2011; pp. 81–100. ISBN 978-90-481-9094-2.
- Norton, C.J.; Gao, X.; Liu, W.; Braun, D.R.; Wu, X. Central-East China-A Plio-Pleistocene Dispersal Corridor: The Current State of Evidence for Hominin Occupations. In *Asian Paleoanthropology: From Africa to China and Beyond*; Norton, C.J., Braun, D.R., Eds.; Springer: Dordrecht, The Netherlands, 2011; pp. 159–168. ISBN 978-90-481-9094-2.
- 58. Tong, H. Occurrences of warm-adapted mammals in north China over the Quaternary Period and their paleo-environmental significance. *Sci. China Earth Sci.* 2007, *50*, 1327–1340. [CrossRef]
- 59. An, Z.; Kutzbach, J.E.; Prell, W.L.; Porter, S.C. Evolution of Asian monsoons and phased uplift of the Himalaya–Tibetan plateau since Late Miocene times. *Nature* 2001, 411, 62–66. [CrossRef]
- Molnar, P.; Boos, W.R.; Battisti, D.S. Orographic Controls on Climate and Paleoclimate of Asia: Thermal and Mechanical Roles for the Tibetan Plateau. *Annu Rev Earth Planet Sci* 2010, 38, 77–102. [CrossRef]
- 61. Hu, X.; Garzanti, E.; Wang, J.; Huang, W.; An, W.; Webb, A. The timing of India-Asia collision onset-Facts, theories, controversies. *Earth Sci. Rev.* **2016**, 160, 264–299. [CrossRef]

- 62. Bae, C.J. The late Middle Pleistocene hominin fossil record of eastern Asia: Synthesis and review. *Am. J. Phys. Anthropol.* 2010, 143, 75–93. [CrossRef]
- 63. Chen, T.; Yang, Q.; Hu, Y.; Bao, W.; Li, T. ESR dating of tooth enamel from Yunxian homo erectus site, China. *Quat. Sci. Rev.* **1997**, 16, 455–458. [CrossRef]
- 64. Grün, R.; Huang, P.; Huang, W.; McDermott, F.; Thorne, A.; Stringer, C.B.; Yan, G. ESR and U-series analyses of teeth from the palaeoanthropological site of Hexian, Anhui Province, China. *J. Hum. Evol.* **1998**, *34*, 555–564. [CrossRef] [PubMed]
- Schepartz, L.A.; Stoutamire, S.; Bekken, D.A. Stegodon orientalis from Panxian Dadong, a Middle Pleistocene archaeological site in Guizhou, South China: Taphonomy, population structure and evidence for human interactions. *Quat. Int.* 2005, 126–128, 271–282. [CrossRef]
- Liu, W.; Zhang, Y.; Wu, X. Middle Pleistocene human cranium from Tangshan (Nanjing), Southeast China: A new reconstruction and comparisons with Homo erectus from Eurasia and Africa. Am. J. Phys. Anthropol. 2005, 127, 253–262. [CrossRef] [PubMed]
- 67. Zhu, R.X.; Potts, R.; Pan, Y.X.; Yao, H.T.; Lü, L.Q.; Zhao, X.; Gao, X.; Chen, L.W.; Gao, F.; Deng, C.L. Early evidence of the genus Homo in East Asia. J. Hum. Evol. 2008, 55, 1075–1085. [CrossRef]
- 68. Wu, X.; Athreya, S. A description of the geological context, discrete traits, and linear morphometrics of the Middle Pleistocene hominin from Dali, Shaanxi Province, China. *Am. J. Phys. Anthropol.* **2013**, *150*, 141–157. [CrossRef]
- 69. Shen, G.; Tu, H.; Xiao, D.; Qiu, L.; Feng, Y.; Zhao, J. Age of Maba hominin site in southern China: Evidence from U-series dating of Southern Branch Cave. *Quat. Geochronol.* 2014, 23, 56–62. [CrossRef]
- 70. Zhu, Z.; Dennell, R.; Huang, W.; Wu, Y.; Rao, Z.; Qiu, S.; Xie, J.; Liu, W.; Fu, S.; Han, J.; et al. New dating of the Homo erectus cranium from Lantian (Gongwangling), China. J. Hum. Evol. 2015, 78, 144–157. [CrossRef]
- Gao, X.; Cote, P.; Blais, J.; Dong, W.; Tong, H.; Derobert, X.; Palma-Lopes, S.; Zhang, S.; Chen, F. Geophysical investigations identify hidden deposits with great potential for discovering Peking Man fossils at Zhoukoudian, China. *Quat. Int.* 2016, 400, 30–35. [CrossRef]
- 72. Liu, W.; Wu, X.; Xing, S. The morphological evidence for the regional continuity and diversity of Middle Pleistocene human evolution in China. *Acta Anthr. Sin.* **2020**, *38*, 473–490, (In Chinese with English abstract).
- 73. Shackleton, N.J.; Backman, J.; Zimmerman, H.; Kent, D.V.; Hall, M.A.; Roberts, D.G.; Schnitker, D.; Baldauf, J.G.; Desprairies, A.; Homrighausen, R.; et al. Oxygen isotope calibration of the onset of ice-rafting and history of glaciation in the North Atlantic region. *Nature* 1984, 307, 620–623. [CrossRef]
- 74. Haug, G.H.; Ganopolski, A.; Sigman, D.M.; Rosell-Mele, A.; Swann, G.E.A.; Tiedemann, R.; Jaccard, S.L.; Bollmann, J.; Maslin, M.A.; Leng, M.J.; et al. North Pacific seasonality and the glaciation of North America 2.7 million years ago. *Nature* 2005, 433, 821–825. [CrossRef]
- 75. Hays, J.D.; Imbrie, J.; Shackleton, N.J. Variations in the Earth's Orbit: Pacemaker of the Ice Ages. *Science* **1976**, *194*, 1121–1132. [CrossRef] [PubMed]
- 76. Ao, H.; Rohling, E.J.; Li, X.; Song, Y.; Roberts, A.P.; Han, Y.; Poulsen, C.J.; Jonell, T.N.; Liebrand, D.; Sun, Q.; et al. Northern hemisphere ice sheet expansion intensified Asian aridification and the winter monsoon across the mid-Pleistocene transition. *Nat. Commun. Earth Environ.* 2023, 4, 36. [CrossRef]
- 77. Herbert, T.D.; Peterson, L.C.; Lawrence, K.T.; Liu, Z. Tropical Ocean Temperatures Over the Past 3.5 Million Years. *Science* 2010, 328, 1530–1534. [CrossRef] [PubMed]
- 78. Rohling, E.J.; Foster, G.L.; Grant, K.M.; Marino, G.; Roberts, A.P.; Tamisiea, M.E.; Williams, F. Sea-level and deep-sea-temperature variability over the past 5.3 million years. *Nature* **2014**, *508*, 477–482. [CrossRef]
- 79. Zhisheng, A.; Guoxiong, W.; Jianping, L.; Youbin, S.; Yimin, L.; Weijian, Z.; Yanjun, C.; Anmin, D.; Li, L.; Jiangyu, M.; et al. Global Monsoon Dynamics and Climate Change. *Annu. Rev. Earth Planet Sci.* **2015**, *43*, 29–77. [CrossRef]
- Jouzel, J.; Masson-Delmotte, V.; Cattani, O.; Dreyfus, G.; Falourd, S.; Hoffmann, G.; Minster, B.; Nouet, J.; Barnola, J.M.; Chappellaz, J.; et al. Orbital and Millennial Antarctic Climate Variability over the Past 800,000 Years. *Science* 2007, 317, 793–796. [CrossRef]
- Sigman, D.M.; Hain, M.P.; Haug, G.H. The polar ocean and glacial cycles in atmospheric CO₂ concentration. *Nature* 2010, 466, 47–55. [CrossRef]
- 82. Lu, H.; Wang, Y. What causes the ice ages in the late Pliocene and Pleistocene? Sci. Bull. 2016, 61, 1164–1172. [CrossRef]
- 83. Martínez-Garcia, A.; Rosell-Melé, A.; McClymont, E.L.; Gersonde, R.; Haug, G.H. Subpolar Link to the Emergence of the Modern Equatorial Pacific Cold Tongue. *Science* 2010, *328*, 1550–1553. [CrossRef]
- 84. Snyder, C.W. Evolution of global temperature over the past two million years. Nature 2016, 538, 226–228. [CrossRef] [PubMed]
- Deng, C.; Shaw, J.; Liu, Q.; Pan, Y.; Zhu, R. Mineral magnetic variation of the Jingbian loess/paleosol sequence in the northern Loess Plateau of China: Implications for Quaternary development of Asian aridification and cooling. *Earth Planet. Sci. Lett.* 2006, 241, 248–259. [CrossRef]
- 86. Wu, F.; Fang, X.; Ma, Y.; Herrmann, M.; Mosbrugger, V.; An, Z.; Miao, Y. Plio–Quaternary stepwise drying of Asia: Evidence from a 3-Ma pollen record from the Chinese Loess Plateau. *Earth Planet. Sci. Lett.* **2007**, 257, 160–169. [CrossRef]
- Zhan, T.; Yang, Y.; Liang, Y.; Liu, X.; Zeng, F.; Ge, J.; Ma, Y.; Zhao, K.; Zhou, X.; Jiang, X.; et al. Decreasing summer monsoon precipitation during the Mid-Pleistocene transition revealed by a pollen record from lacustrine deposits of the Northeast Plain of China. *Palaeogeogr. Palaeoclimatol. Palaeoecol.* 2023, 611, 111357. [CrossRef]
- Zhou, X.; Yang, J.; Xiao, G.; Wang, J.; Hu, Y.; Zheng, Y.; Liu, J.; Li, X. Megacycles of climate and vegetation in East Asia since 3 Ma. *Catena* 2023, 229, 107195. [CrossRef]

- 89. Ruddiman, W.F.; Raymo, M.; McIntyre, A. Matuyama 41,000-year cycles: North Atlantic Ocean and northern hemisphere ice sheets. *Earth Planet. Sci. Lett.* **1986**, *80*, 117–129. [CrossRef]
- 90. Mudelsee, M.; Schulz, M. The Mid-Pleistocene climate transition: Onset of 100 ka cycle lags ice volume build-up by 280 ka. *Earth Planet. Sci. Lett.* **1997**, *151*, 117–123. [CrossRef]
- Head, M.; Gibbard, P. Early–Middle Pleistocene Transitions: The Land-Ocean Evidence; Geological Society of London: London, UK, 2005; pp. 1–18. ISBN 978-18-6239-181-9.
- Clark, P.U.; Archer, D.; Pollard, D.; Blum, J.D.; Rial, J.A.; Brovkin, V.; Mix, A.C.; Pisias, N.G.; Roy, M. The middle Pleistocene transition: Characteristics, mechanisms, and implications for long-term changes in atmospheric pCO2. *Quat. Sci. Rev.* 2006, 25, 3150–3184. [CrossRef]
- 93. Elderfield, H.; Ferretti, P.; Greaves, M.; Crowhurst, S.; McCave, I.N.; Hodell, D.; Piotrowski, A.M. Evolution of Ocean Temperature and Ice Volume Through the Mid-Pleistocene Climate Transition. *Science* **2012**, *337*, 704–709. [CrossRef]
- Zhang, J.; Li, J.; Guo, B.; Ma, Z.; Li, X.; Ye, X.; Yu, H.; Liu, J.; Yang, C.; Zhang, S.; et al. Magnetostratigraphic age and monsoonal evolution recorded by the thickest Quaternary loess deposit of the Lanzhou region, western Chinese Loess Plateau. *Quat. Sci. Rev.* 2016, 139, 17–29. [CrossRef]
- Jansen, J.H.F.; Kuijpers, A.; Troelstra, S.R. A Mid-Brunhes Climatic Event: Long-Term Changes in Global Atmosphere and Ocean Circulation. Science 1986, 232, 619–622. [CrossRef] [PubMed]
- 96. Da, S.; Zhang, Z.; Li, Y.; Xu, Q.; Fan, B.; Wang, S.; Dong, J.; Wang, Y.; Chi, Z. Pollen-based quantitative paleoclimatic record spanning the Mid-Brunhes Event in the Nihewan Basin, north China. *Palaeogeogr. Palaeoclimatol. Palaeoecol.* 2023, 612, 111377. [CrossRef]
- 97. Ao, H.; Rohling, E.J.; Stringer, C.; Roberts, A.P.; Dekkers, M.J.; Dupont-Nivet, G.; Yu, J.; Liu, Q.; Zhang, P.; Liu, Z.; et al. Two-stage mid-Brunhes climate transition and mid-Pleistocene human diversification. *Earth Sci. Rev.* 2020, 210, 103354. [CrossRef]
- 98. Dennell, R.W. The Nihewan Basin of North China in the Early Pleistocene: Continuous and flourishing, or discontinuous, infrequent and ephemeral occupation? *Quat. Int.* 2013, 295, 223–236. [CrossRef]
- 99. Ao, H.; Deng, C.; Dekkers, M.J.; Liu, Q. Magnetic mineral dissolution in Pleistocene fluvio-lacustrine sediments, Nihewan Basin (North China). *Earth Planet. Sci. Lett.* **2010**, 292, 191–200. [CrossRef]
- Zeng, L.; Lu, H.; Yi, S.; Stevens, T.; Xu, Z.; Zhuo, H.; Yu, K.; Zhang, H. Long-term Pleistocene aridification and possible linkage to high-latitude forcing: New evidence from grain size and magnetic susceptibility proxies from loess-paleosol record in northeastern China. *Catena* 2017, 154, 21–32. [CrossRef]
- 101. Maher, B.A.; Thompson, R.; Zhou, L.P. Spatial and temporal reconstructions of changes in the Asian palaeomonsoon: A new mineral magnetic approach. *Earth Planet. Sci. Lett.* **1994**, 125, 461–471. [CrossRef]
- 102. Maher, B.A.; Thompson, R. Paleorainfall Reconstructions from Pedogenic Magnetic Susceptibility Variations in the Chinese Loess and Paleosols. *Quat. Res.* **1995**, *44*, 383–391. [CrossRef]
- 103. Guo, Z.; Liu, T.; Fedoroff, N.; Wei, L.; Ding, Z.; Wu, N.; Lu, H.; Jiang, W.; An, Z. Climate extremes in Loess of China coupled with the strength of deep-water formation in the North Atlantic. *Glob. Planet. Change* **1998**, *18*, 113–128. [CrossRef]
- 104. Wang, W. Phytoliths reveal cycling Pleistocene climate changes at a Paleolithic site in the lower reaches of the Yangtze River, East China. *Rev. Palaeobot. Palynol.* 2022, 306, 104764. [CrossRef]
- 105. Hu, C.; Li, W.; Cao, L.; Xu, G.; Zhou, Y. Evidence for wetter climate recorded in the Jingxian red clay section since approximately 840 ka ago and its relationship with the East Asian summer monsoon intensity. *Quat. Int.* **2019**, *532*, 57–65. [CrossRef]
- 106. Shen, X.; Hong, H.; Huang, S.; Algeo, T.J.; Huang, Q.; Bae, C.J.; Yin, K.; Wang, C.; Fang, Q.; Liu, C. Terrestrial paleoclimate changes recorded by Pleistocene red earth deposits at the Gaolingpo Paleolithic site, Bose Basin, South China. *Palaeogeogr. Palaeoclimatol. Palaeoecol.* 2023, 614, 111438. [CrossRef]
- 107. Cheng, F.; Hong, H.; Bae, C.J.; Li, Z.; Algeo, T.J.; Huang, S.; Cheng, L.; Fang, Q. Geochemical and detrital zircon U-Pb geochronological constraints on provenance of the Xiaomei red earth sediments (Bose Basin, Guangxi Province, southern China). *Palaeogeogr. Palaeoclimatol. Palaeoecol.* 2018, 510, 49–62. [CrossRef]
- 108. Sun, F.; Wang, Y.; Wang, Y.; Jin, C.; Deng, T.; Wolff, B. Paleoecology of Pleistocene mammals and paleoclimatic change in South China: Evidence from stable carbon and oxygen isotopes. *Palaeogeogr. Palaeoclimatol. Palaeoecol.* **2019**, 524, 1–12. [CrossRef]
- Li, S.; Li, J.; Ferguson, D.K.; Wang, N.; He, X.; Yao, J. Palynological analysis of the late Early Pleistocene sediments from Queque Cave in Guangxi, South China. *Quat. Int.* 2014, 354, 24–34. [CrossRef]
- 110. Tong, H.; Zhang, B.; Chen, X.; Wang, X.; Sun, J. Chronological significance of the mammalian fauna from the Early Pleistocene Shanshenmiaozui site in Nihewan Basin, northern China. *Acta Anthr. Sin.* **2021**, *40*, 469–489. [CrossRef]
- 111. Ao, H.; Dekkers, M.J.; Wei, Q.; Qiang, X.; Xiao, G. New evidence for early presence of hominids in North China. *Sci. Rep.* **2013**, *3*, 2403. [CrossRef]
- 112. Wei, Q.; Pei, S.; Ao, H. Putaoyuan Paleolithic site from the Lower Pleistocene of the Nihewan Basin. *Acta Anthr. Sin.* **2016**, *35*, 321–330, (In Chinese with English abstract).
- 113. Ao, H.; An, Z.; Dekkers, M.J.; Wei, Q.; Pei, S.; Zhao, H.; Zhao, H.; Xiao, G.; Qiang, X.; Wu, D.; et al. High-resolution record of geomagnetic excursions in the Matuyama chron constrains the ages of the Feiliang and Lanpo Paleolithic sites in the Nihewan Basin, North China. *Geochem. Geophys. Geosyst.* 2012, 13, Q08017. [CrossRef]
- 114. Zhu, R.X.; Potts, R.; Xie, F.; Hoffman, K.A.; Deng, C.L.; Shi, C.D.; Pan, Y.X.; Wang, H.Q.; Shi, R.P.; Wang, Y.C.; et al. New evidence on the earliest human presence at high northern latitudes in northeast Asia. *Nature* **2004**, 431, 559–562. [CrossRef]

- 115. Deng, C.; Wei, Q.; Zhu, R.; Wang, H.; Zhang, R.; Ao, H.; Chang, L.; Pan, Y. Magnetostratigraphic age of the Xiantai Paleolithic site in the Nihewan Basin and implications for early human colonization of Northeast Asia. *Earth Planet. Sci. Lett.* 2006, 244, 336–348. [CrossRef]
- 116. Zhu, R.X.; Hoffman, K.A.; Potts, R.; Deng, C.L.; Pan, Y.X.; Guo, B.; Shi, C.D.; Guo, Z.T.; Yuan, B.Y.; Hou, Y.M.; et al. Earliest presence of humans in northeast Asia. *Nature* 2001, *413*, 413–417. [CrossRef]
- 117. Yang, J.; Zhang, Z.; Li, Y.; Wang, F.; Fan, B.; She, Z.; Xie, H.; Wang, S.; Da, S. Environment of the Early Pleistocene Banshan Paleolithic Site in the Nihewan Basin, North China. *Front. Earth Sci.* **2022**, *10*, 830798. [CrossRef]
- 118. Wang, F. Stone artifacts from the newly discovered site of Nanshanbian, Nihewan Basin. *Acta Anthropol. Sin.* **2016**, *35*, 331–342, (In Chinese with English abstract).
- 119. Deng, C.; Xie, F.; Liu, C.; Ao, H.; Pan, Y.; Zhu, R. Magnetochronology of the Feiliang Paleolithic site in the Nihewan Basin and implications for early human adaptability to high northern latitudes in East Asia. *Geophys. Res. Lett.* 2007, 34, L14301. [CrossRef]
- Pei, S.; Deng, C.; de la Torre, I.; Jia, Z.; Ma, D.; Li, X.; Wang, X. Magnetostratigraphic and archaeological records at the Early Pleistocene site complex of Madigou (Nihewan Basin): Implications for human adaptations in North China. *Palaeogeogr. Palaeoclimatol. Palaeoecol.* 2019, 530, 176–189. [CrossRef]
- 121. Wang, H.; Deng, C.; Zhu, R.; Xie, F. Paleomagnetic dating of the Cenjiawan Paleolithic site in the Nihewan Basin, northern China. *Sci. China Ser. D Earth Sci.* **2006**, *49*, 295–303. [CrossRef]
- 122. Wang, H.; Deng, C.; Zhu, R.; Wei, Q.; Hou, Y.; Boëda, E. Magnetostratigraphic dating of the Donggutuo and Maliang Paleolithic sites in the Nihewan Basin, North China. *Quat. Res.* **2005**, *64*, 1–11. [CrossRef]
- 123. Liu, P.; Deng, C.; Li, S.; Zhu, R. Magnetostratigraphic dating of the Huojiadi Paleolithic site in the Nihewan Basin, North China. *Palaeogeogr. Palaeoclimatol. Palaeoecol.* **2010**, 298, 399–408. [CrossRef]
- 124. Shen, G.; Gao, X.; Gao, B.; Granger, D.E. Age of Zhoukoudian Homo erectus determined with ²⁶Al/¹⁰Be burial dating. *Nature* **2009**, 458, 198–200. [CrossRef]
- 125. Guo, Y.; Xian, Q.; Lu, C.; Niu, D. Redating the Zhuwobu Paleolithic site in the Huailai basin, North China, using the MET-pIRIR procedure on K-feldspars. *Front. Earth Sci.* 2022, *10*, 932834. [CrossRef]
- Zuo, T.; Cheng, H.; Liu, P.; Xie, F.; Deng, C. Magnetostratigraphic dating of the Hougou Paleolithic site in the Nihewan Basin, North China. Sci. China Earth Sci. 2011, 54, 1643–1650. [CrossRef]
- 127. Liu, Y.; Hou, Y.; Wei, Q.; Liu, C. The first lower Paleolithic site of Dongpo discovered in the middle Nihewan Basin. *Acta Anthropol. Sin.* **2010**, *29*, 115–122, (In Chinese with English abstract).
- 128. Guo, Y.; Li, B.; Zhang, J.; Yuan, B.; Xie, F.; Roberts, R.G. Luminescence ages for three 'Middle Palaeolithic' sites in the Nihewan Basin, northern China, and their archaeological and palaeoenvironmental implications. *Quat. Res.* **2016**, *85*, 456–470. [CrossRef]
- 129. Zhu, Z.; Dennell, R.; Huang, W.; Wu, Y.; Qiu, S.; Yang, S.; Rao, Z.; Hou, Y.; Xie, J.; Han, J.; et al. Hominin occupation of the Chinese Loess Plateau since about 2.1 million years ago. *Nature* **2018**, *559*, 608–612. [CrossRef]
- Zhu, R.; An, Z.; Potts, R.; Hoffman, K.A. Magnetostratigraphic dating of early humans in China. *Earth-Sci. Rev.* 2003, 61, 341–359.
 [CrossRef]
- Kong, P.; Jia, J.; Zheng, Y. Cosmogenic ²⁶Al/¹⁰Be burial dating of the Paleolithic at Xihoudu, North China. *J. Hum. Evol.* 2013, 64, 466–470. [CrossRef]
- 132. Sun, X.; Lu, H.; Wang, S.; Yi, L.; Li, Y.; Bahain, J.J.; Voinchet, P.; Hu, X.; Zeng, L.; Zhang, W.; et al. Early human settlements in the southern Qinling Mountains, central China. *Quat. Sci. Rev.* 2017, *164*, 168–186. [CrossRef]
- 133. Xia, W.T.; Wang, S.J.; Xia, N.; Lu, H.Y.; Wang, X.Y.; Sun, X.F.; Zhang, H.Y.; Zhang, W.C.; Zhuo, H.X.; Xing, L.D.; et al. Lithic artifacts excavated from Locality 3 of the Longgangsi site in Hanzhong Basin, Shaanxi province. *Acta Anthropol. Sin.* 2018, 37, 529–541, (In Chinese with English abstract).
- 134. Xing, S.; Martinón-Torres, M.; Deng, C.; Shao, Q.; Wang, Y.; Luo, Y.; Zhou, X.; Pan, L.; Ge, J.; Bermúdez De Castro, J.M.; et al. Early Pleistocene hominin teeth from Meipu, southern China. *J. Hum. Evol.* **2021**, *151*, 102924. [CrossRef]
- Liu, D.; Sun, X.; Lu, C.; Zhang, G.; Yi, L.; Hu, X.; Guo, X.; Lu, Y.; Wang, S.; Lu, H. Stratigraphy and chronology of two newly discovered Early Pleistocene Palaeolithic sites in the Hanjiang River Valley, Central China. *Palaeogeogr. Palaeoclimatol. Palaeoecol.* 2022, 605, 111229. [CrossRef]
- 136. de Lumley, H.; de Lumley, M.-A.; Abdessadok, S.; Bahain, J.-J.; Batalla, I.; Llasat, G.; Cauche, D.; Comentale, C.; Echassoux, A.; Grimaud-Hervé, D.; et al. *Le site de l'homme de Yunxian, Quyuanhekou, Quingqu, Yunxian, province du Hubei*; Éditions Recherche sur les Civilisations: Paris, France, 2008; p. 589. ISBN 978-227-106-610-7.
- 137. Lu, H.; Zhang, H.; Wang, S.; Cosgrove, R.; Sun, X.; Zhao, J.; Sun, D.; Zhao, C.; Shen, C.; Wei, M. Multiphase timing of hominin occupations and the paleoenvironment in Luonan Basin, Central China. *Quat. Res.* **2011**, *76*, 142–147. [CrossRef]
- 138. Liu, X.; Shen, G.; Tu, H.; Lu, C.; Granger, D.E. Initial ²⁶Al/¹⁰Be burial dating of the hominin site Bailong Cave in Hubei Province, central China. *Quat. Int.* **2015**, *389*, 235–240. [CrossRef]
- 139. Liu, D.; Sun, X.; Hu, X.; Yi, L.; Guo, X.; Wang, Y.; Wang, S.; Lu, H. Evidence of Middle Pleistocene hominin migration in the Qinling Mountains (central China) from the Miaokou Paleolithic site. *J. Geogr. Sci.* **2022**, *32*, 358–374. [CrossRef]
- 140. Sun, X.; Lu, H.; Wang, S.; Cosgrove, R.; Zhang, W.; Yu, K.; Zhuo, H. Age of newly discovered Paleolithic assemblages at Liuwan site Luonan Basin, central China. *Quat. Int.* **2014**, *347*, 193–199. [CrossRef]
- Li, H.; Li, C.; Kuman, K.; Cheng, J.; Yao, H.; Li, Z. The Middle Pleistocene handaxe site of Shuangshu in the Danjiangkou Reservoir Region, central China. J. Archaeol. Sci. 2014, 52, 391–409. [CrossRef]

- 142. Lu, H.; Sun, X.; Wang, S.; Cosgrove, R.; Zhang, H.; Yi, S.; Ma, X.; Wei, M.; Yang, Z. Ages for hominin occupation in Lushi Basin, middle of South Luo River, central China. *J. Hum. Evol.* **2011**, *60*, 612–617. [CrossRef]
- 143. Sun, X.; Lu, H.; Wang, S.; Yi, S.; Shen, C.; Zhang, W. TT-OSL dating of Longyadong Middle Paleolithic site and paleoenvironmental implications for hominin occupation in Luonan Basin (central China). *Quat. Res.* **2013**, *79*, 168–174. [CrossRef]
- 144. Zhuo, H.; Lu, H.; Wang, S.; Ahmad, K.; Sun, W.; Zhang, H.; Yi, S.; Li, Y.; Wang, X. Chronology of newly-discovered Paleolithic artifact assemblages in Lantian (Shaanxi province), central China. *Quat. Res.* **2016**, *86*, 316–325. [CrossRef]
- 145. Pei, S.; Niu, D.; Guan, Y.; Nian, X.; Yi, M.; Ma, N.; Li, X.; Sahnouni, M. Middle Pleistocene hominin occupation in the Danjiangkou Reservoir Region, Central China: Studies of formation processes and stone technology of Maling 2A site. J. Archaeol. Sci. 2015, 53, 391–407. [CrossRef]
- 146. Sun, X.; Yi, S.; Lu, H.; Zhang, W. TT-OSL and post-IR IRSL dating of the Dali Man site in central China. *Quat. Int.* **2017**, 434, 99–106. [CrossRef]
- 147. Wang, S.; Huang, P. Stratigraphy and TL dating of Paleolithic sites in the Luonan Basin, southern Shannxi, China. *Acta Anthropol. Sin.* **2001**, *20*, 229–237, (In Chinese with English abstract).
- 148. Yang, S.; Hou, Y.; Pelegrin, J. A Late Acheulean Culture on the Chinese Loess Plateau: The techno-economic behavior of the Dingcun lithic industry. *Quat. Int.* **2016**, 400, 73–85. [CrossRef]
- 149. Wang, G.; Huang, W.; Liu, Y. *Discovery of the Yujiashan Paleolithic site in Qishan, Shaanxi Province*; Geological Society of China: Tianjin, China, 1983; (In Chinese with English abstract).
- 150. Liu, F.; Du, S. Research on Stone Artifacts Unearthed in 1998 from the Beiyao Loessic Paleolithic Site, Luoyang City. *Acta Anthropol. Sin.* **2011**, *30*, 13–21, (In Chinese with English abstract).
- Feng, X.; Zhou, H.; Ba, Z.; Zhang, G.; Wang, P.; Zhang, Z. Discovery and study of the fossil skull of the Yuling Man. *Areal Res. Dev.* 1993, *S1*, 1–7, (In Chinese with English abstract).
- 152. Mead, J.I.; Jin, C.; Wei, G.; Sun, C.; Wang, Y.; Swift, S.L.; Zheng, L. New data on Leptobos crassus (Artiodactyla, Bovidae) from Renzidong Cave, Early Pleistocene (Nihewanian) of Anhui, China, and an overview of the genus. *Quat. Int.* 2014, 354, 139–146. [CrossRef]
- 153. Zhang, S.; Jin, C.; Wei, G.; Xu, Q.; Han, L.; Zheng, L. On the artifacts unearthed from the Renzidong paleolithic site in 1998. *Acta Anthropol. Sin.* **2000**, *19*, 169–255, (In Chinese with English abstract).
- 154. Guan, Y.; Xu, X.; Kuman, K.; Wu, H.; Zhou, Z.; Gao, X. The absence of Acheulean: Qiliting Mode 1 site and the Mode 1 occupations in southeast China. *Quat. Int.* **2018**, *480*, 152–165. [CrossRef]
- 155. Zhao, Q.; Yang, H. A preliminary study on red earth and changes of Quaternary environment in South China. *Quat. Sci.* **1995**, *2*, 107–116, (In Chinese with English abstract).
- 156. Han, L. Paleolithic sites found in Yangshan, Sunbu Town, Xuancheng, Anhui province. *Acta Palaeontol. Sin.* 2006, 25, 172, (In Chinese with English abstract).
- 157. Fang, Y.; Huang, Y.; Liang, R. Discovery of Early Paleolithic relic at Maozhushan site in Ningguo, Anhui Province. *Acta Anthropol. Sin.* **2001**, *20*, 115–124, (In Chinese with English abstract).
- 158. Zhu, C.; Zhang, Y.; Ma, C.; Fang, Y.; Wu, C. Study on paleomagnetic age and magnetic susceptibility of the Heshangdun Paleolithic site in Jintan, Jiangsu Province. *J. Stratigr.* **2007**, *1*, 35–44, (In Chinese with English abstract).
- 159. Fang, Y.; Shen, G. Retrospect of Twenty Years Paleolithic Archaeology in Jiangsu. *Southeast Cult.* **2010**, *6*, 48–55, (In Chinese with English abstract).
- 160. Shen, G.; Fang, Y.; Bischoff, J.L.; Feng, Y.; Zhao, J. Mass spectrometric U-series dating of the Chaoxian hominin site at Yinshan, eastern China. *Quat. Int.* **2010**, *211*, 24–28. [CrossRef]
- 161. Wu, X. On the origin of modern humans in China. Quat. Int. 2004, 117, 131–140. [CrossRef]
- 162. Wu, X.; Pei, S.; Cai, Y.; Tong, H.; Li, Q.; Dong, Z.; Sheng, J.; Jin, Z.; Ma, D.; Xing, S.; et al. Archaic human remains from Hualongdong, China, and Middle Pleistocene human continuity and variation. *Proc. Natl. Acad. Sci. USA* 2019, *116*, 9820–9824. [CrossRef]
- Fang, Y.; He, W.; Shen, G.; Zhu, L. New excavation of Lianhua cave in Zhejiang City, Jiangsu, East China. *Acta Palaeontol. Sin.* 2005, 1, 87–95, (In Chinese with English abstract).
- 164. Li, Y. New Study on Lithic Artifacts of Shilongtou Site in Daye County. *Jianghan Archaeol.* 2011, 2, 45–53, (In Chinese with English abstract).
- 165. Han, F.; Bahain, J.; Deng, C.; Boëda, É.; Hou, Y.; Wei, G.; Huang, W.; Garcia, T.; Shao, Q.; He, C.; et al. The earliest evidence of hominid settlement in China: Combined electron spin resonance and uranium series (ESR/U-series) dating of mammalian fossil teeth from Longgupo cave. Quat. Int. 2017, 434, 75–83. [CrossRef]
- 166. Wei, W.; Potts, R.; Yamei, H.; Yunfa, C.; Huaying, W.; Baoyin, Y.; Weiwen, H. Early Pleistocene hominid teeth recovered in Mohui cave in Bubing Basin, Guangxi, South China. *Sci. Bull.* **2005**, *50*, 2777–2782. [CrossRef]
- 167. Shao, Q.; Bahain, J.; Wang, W.; Zhu, M.; Voinchet, P.; Lin, M.; Douville, E. Coupled ESR and U-series dating of early Pleistocene Gigantopithecus faunas at Mohui and Sanhe Caves, Guangxi, southern China. *Quat. Geochronol.* 2015, 30, 524–528. [CrossRef]
- 168. Luo, L.; Granger, D.E.; Tu, H.; Lai, Z.; Shen, G.; Bae, C.J.; Ji, X.; Liu, J. The first radiometric age by isochron 26Al/10Be burial dating for the Early Pleistocene Yuanmou hominin site, southern China. *Quat. Geochronol.* **2020**, *55*, 101022. [CrossRef]
- 169. Yamei, H.; Potts, R.; Baoyin, Y.; Zhengtang, G.; Deino, A.; Wei, W.; Clark, J.; Guangmao, X.; Weiwen, H. Mid-Pleistocene Acheulean-like stone technology of the Bose basin, South China. *Science* **2000**, *287*, 1622–1626.

- 170. Wang, W.; Bae, C.; Huang, S.; Huang, X.; Tian, F.; Mo, J.; Huang, Z.; Huang, C.; Xie, S.; Li, D. Middle Pleistocene bifaces from Fengshudao (Bose Basin, Guangxi, China). *J. Hum. Evol.* **2014**, *69*, 110–122. [CrossRef]
- 171. Wang, W.; Mo, J.; Huang, Z. Recent discovery of handaxes associated with tektites in the Nanbanshan locality of the Damei site, Bose basin, Guangxi, South China. *Sci. Bull.* **2008**, *53*, 878–883. [CrossRef]
- 172. Michel, V.; Feng, X.; Shen, G.; Cauche, D.; Moncel, M.; Gallet, S.; Gratuze, B.; Wei, J.; Ma, X.; Liu, K. First 40Ar/39Ar analyses of Australasian tektites in close association with bifacially worked artifacts at Nalai site in Bose Basin, South China: The question of the early Chinese Acheulean. J. Hum. Evol. 2021, 153, 102953. [CrossRef]
- 173. Huang, S.; Wang, W.; Bae, C.J.; Xu, G.; Liu, K. Recent Paleolithic field investigations in Bose Basin (Guangxi, China). *Quat. Int.* **2012**, *281*, 5–9. [CrossRef]
- 174. Hou, Y.; Gao, L.; Huang, W.; Xie, G.; Lin, Q.; Wang, W.; Tian, F. A report on the 1993 excavation of the Gaolingpo Paleolithic site in the Bose basin. *Acta Anthropol. Sin.* **2011**, *30*, 1–12, (In Chinese with English abstract).
- 175. Pei, S.; Chen, F.; Zhan, G. Preliminary report on the excavation of the Liuhuaishan paleolithic site at Baise, South China Paleolithic Site at Baise, South China. *Acta Anthropol. Sin.* **2007**, *26*, 1–15, (In Chinese with English abstract).
- 176. Tu, H.; Shen, G.; Liu, X.; Qiu, L.; Pan, G.; Feng, Y.; Zhao, J. U-series dating of hominin fossil-bearing Panlong Cave in Guangdong Province, southern China. *Quat. Int.* 2017, 434, 92–98. [CrossRef]
- 177. Xie, G.; Lin, Q.; Huang, X. A preliminary report on the excavation of the Baidu site in the Bose Basin, South China. *Acta Anthropol. Sin.* **2010**, *29*, 355–371, (In Chinese with English abstract).
- 178. Wei, G.; Huang, W.; Boëda, E.; Forestier, H.; He, C.; Chen, S.; Zhao, J.; Li, Y.; Hou, Y.; Pang, L.; et al. Recent discovery of a unique Paleolithic industry from the Yumidong Cave site in the Three Gorges region of Yangtze River, southwest China. *Quat. Int.* 2017, 434, 107–120. [CrossRef]
- 179. Zhang, J.; Huang, W.; Hu, Y.; Yang, S.; Zhou, L. Optical dating of flowstone and silty carbonate-rich sediments from Panxian Dadong Cave, Guizhou, southwestern China. *Quat. Geochronol.* **2015**, *30*, 479–486. [CrossRef]
- 180. Shen, G.; Li, J.; Ji, X. Dating of Zhangkou Cave in Jiuxiang, Yiliang: Evidence of human activity in China between 40 and 100 ka. *Sci. Bull.* **2004**, *23*, 2464–2467. (In Chinese)
- 181. Shen, G.; Jin, L. U-series age of Yanhui Cave, the site of Tongzi Man. *Acta Anthropol. Sin.* **1991**, *1*, 65–72, (In Chinese with English abstract).
- 182. Shen, G.; Jin, L. U-series age of speleothem samples from Xiaohui Cave in Shuicheng, Guizhou Province. *Carsologica. Sin.* **1992**, 2, 65–71. (In Chinese)
- Li, J.; Chen, Z.; Yu, S. Lingfengdong-the first lower Paleolithic site found in Fujian Province. Acta Anthropol. Sin. 2001, 20, 247–255, (In Chinese with English abstract).
- 184. Lu, C.; Xu, X.; Sun, X. Re-dating Changyang Cave in Hubei province, southern China. Quat. Int. 2020, 537, 1–8. [CrossRef]
- 185. Gao, X.; Huang, W.; Xu, Z.; Ma, Z.; Olsen, J.W. A hominins dental carving unearthed from Xinglong Cave in the Three Gorges from 120,000 to 150,000 years ago. *Sci. Bull.* **2003**, *23*, 2466–2472. (In Chinese)
- 186. Zhang, Z. "Fengkai Man"—The earliest human fossil in Lingnan so far. Lingnan Cult. Hist. 2004, 3, 15. (In Chinese)
- Peng, F.; Pei, S.; Ma, N.; Gao, X.; Li, G. A report on the 2007 excavation of the Ranjialukou Paleolithic Site in the Three Gorges Region, China. *Acta Anthropol. Sin.* 2009, 28, 130–146, (In Chinese with English abstract).
- 188. Yu, H.; Dong, W. Pleistocene mammalian fauna from the Jiaojie cave at Acheng, Heilongjiang Province. *Quat. Res.* **2011**, *31*, 675–688, (In Chinese with English abstract).
- Ge, J.; Wang, Y.; Shan, M.; Feng, X.; Chen, F.; Wu, H.; Li, Q.; Zhou, X.; Li, Y.; Tang, R.; et al. Evidence from the Dayao Paleolithic site, Inner Mongolia for human migration into arid northwest China during mid-Pleistocene interglacials. *Quat. Res.* 2021, 103, 113–129. [CrossRef]
- 190. Zheng, G.; Kang, Y. Thermoluminescence dating of Jinniushan Archaeological Site. *Acta Anthropol. Sin.* **1994**, *13*, 257–259, (In Chinese with English abstract).
- 191. Zhang, L.; Shen, K.; Fu, R.; Zhao, J. Preliminary results of uranium dating from the Miaohoushan site in Benxi, Liaoning Province. *Southeast Cult.* 2007, *3*, 54–57. (In Chinese)
- 192. Han, F.; Sun, C.; Bahain, J.; Zhao, J.; Lin, M.; Xing, S.; Yin, G. Coupled ESR and U-series dating of fossil teeth from Yiyuan hominin site, northern China. *Quat. Int.* **2016**, *400*, 195–201. [CrossRef]
- 193. Guo, Y.; Sun, C.; Luo, L.; Yang, L.; Han, F.; Tu, H.; Lai, Z.; Jiang, H.; Bae, C.J.; Shen, G.; et al. ²⁶Al/¹⁰Be Burial Dating of the Middle Pleistocene Yiyuan Hominin Fossil Site, Shandong Province, Northern China. *Sci. Rep.* **2019**, *9*, 6961. [CrossRef]
- 194. Chen, F.; Welker, F.; Shen, C.; Bailey, S.; Bergmann, I.; Davis, S.; Xia, H.; Wang, H.; Fischer, R.; Freidline, S.; et al. A late Middle Pleistocene Denisovan mandible from the Tibetan Plateau. *Nature* **2019**, *569*, 409–412. [CrossRef]
- 195. Zhao, Y.; Zhou, J.; Li, F.; Chen, F. Excavation of the Paleolithic site of Yangshang, Zhangjiachuan County, Gansu. *Archaeology* **2019**, *5*, 66–77. (In Chinese)
- 196. Yang, S.; Deng, C.; Zhu, R.; Petraglia, M.D. The Paleolithic in the Nihewan Basin, China: Evolutionary history of an Early to Late Pleistocene record in Eastern Asia. *Evol. Anthropol.* **2020**, *29*, 125–142. [CrossRef]
- 197. Liu, Y.; Hu, Y.; Wei, Q. Early to Late Pleistocene human settlements and the evolution of lithic technology in the Nihewan Basin, North China: A macroscopic perspective. *Quat. Int.* **2013**, *295*, 204–214. [CrossRef]

- Ao, H.; An, Z.; Dekkers, M.J.; Li, Y.; Xiao, G.; Zhao, H.; Qiang, X. Pleistocene magnetochronology of the fauna and Paleolithic sites in the Nihewan Basin: Significance for environmental and hominin evolution in North China. *Quat. Geochronol.* 2013, 18, 78–92. [CrossRef]
- 199. Sun, X.; Lu, Y.; Wen, S. Chronological problems in Chinese human fossil sites. Sci. Bull. 2020, 65, 2136–2144. [CrossRef]
- Wang, S.; Lu, H. Taphonomic and paleoenvironmental issues of the Pleistocene loessic Paleolithic sites in the Qinling Mountains, central China. Sci. China Earth Sci. 2016, 59, 1519–1528. [CrossRef]
- 201. Sun, X.; Jia, X.; Lu, H.; Wang, X.; Yi, S.; Wang, X.; Xu, Z.; Lei, F.; Han, Z. A modified depositional hypothesis of the Hanjiang Loess in the southern Qinling Mountains, central China. *Prog. Phys. Geogr.* **2017**, *41*, 775–787. [CrossRef]
- Zhang, H.; Lu, H.; Jiang, S.; Vandenberghe, J.; Wang, S.; Cosgrove, R. Provenance of loess deposits in the Eastern Qinling Mountains (central China) and their implications for the paleoenvironment. *Quat. Sci. Rev.* 2012, 43, 94–102. [CrossRef]
- 203. Potts, R.; Behrensmeyer, A.K.; Faith, J.T.; Tryon, C.A.; Brooks, A.S.; Yellen, J.E.; Deino, A.L.; Kinyanjui, R.; Clark, J.B.; Haradon, C.M.; et al. Environmental dynamics during the onset of the Middle Stone Age in eastern Africa. *Science* 2018, 360, 86–90. [CrossRef]
- 204. Schaebitz, F.; Asrat, A.; Lamb, H.F.; Cohen, A.S.; Foerster, V.; Duesing, W.; Kaboth-Bahr, S.; Opitz, S.; Viehberg, F.A.; Vogelsang, R.; et al. Hydroclimate changes in eastern Africa over the past 200,000 years may have influenced early human dispersal. *Commun. Earth Environ.* 2021, 2, 123. [CrossRef]
- 205. Caley, T.; Extier, T.; Collins, J.A.; Schefuß, E.; Dupont, L.; Malaizé, B.; Rossignol, L.; Souron, A.; McClymont, E.L.; Jimenez-Espejo, F.J.; et al. A two-million-year-long hydroclimatic context for hominin evolution in southeastern Africa. *Nature* 2018, 560, 76–79. [CrossRef]
- 206. Lupien, R.L.; Russell, J.M.; Subramanian, A.; Kinyanjui, R.; Beverly, E.J.; Uno, K.T.; de Menocal, P.; Dommain, R.; Potts, R. Eastern African environmental variation and its role in the evolution and cultural change of Homo over the last 1 million years. *J. Hum. Evol.* 2021, 157, 103028. [CrossRef]
- Potts, R.; Dommain, R.; Moerman, J.W.; Behrensmeyer, A.K.; Deino, A.L.; Riedl, S.; Beverly, E.J.; Brown, E.T.; Deocampo, D.; Kinyanjui, R.; et al. Increased ecological resource variability during a critical transition in hominin evolution. *Sci. Adv.* 2020, *6*, c8975. [CrossRef] [PubMed]
- He, J.; Kreft, H.; Gao, E.; Wang, Z.; Jiang, H. Patterns and drivers of zoogeographical regions of terrestrial vertebrates in China. J. Biogeogr. 2017, 44, 1172–1184. [CrossRef]
- Martinón-Torres, M.; Xing, S.; Liu, W.; Bermúdez De Castro, J.M. A "source and sink" model for East Asia? Preliminary approach through the dental evidence. *Comptes Rendus Palevol* 2018, 17, 33–43. [CrossRef]
- 210. Yang, X.; Wang, X.; Van Balen, R.T.; Prins, M.A.; Wang, S.; van Buuren, U.; Lu, H. Fluvial terrace formation and its impacts on early human settlement in the Hanzhong basin, Qinling Mountains, central China. *Glob. Planet. Change* **2019**, *178*, 1–14. [CrossRef]
- Fox, M.L.; Tierney, J.; Lu, H.; Wang, S.; Xia, W.; Zhang, H.; Wu, J. Leaf wax isotopes reveal distinct hominin paleoenvironments in the Eastern Qinling Mountains of central China. *Quat. Sci. Rev.* 2023, 299, 107845. [CrossRef]
- 212. Li, H.; Kuman, K.; Li, C. What is currently (un)known about the Chinese Acheulean, with implications for hypotheses on the earlier dispersal of hominids. *Comptes Rendus Palevol* **2018**, *17*, 120–130. [CrossRef]
- Li, H.; Lotter, M.G.; Kuman, K.; Lei, L.; Wang, W. Population dynamics during the Acheulean at ~0.8 Ma in East and Southeast Asia: Considering the influence of two geological cataclysms. *Palaeogeogr. Palaeoclimatol. Palaeoecol.* 2021, 562, 109927. [CrossRef]
- 214. Dennell, R.W. *The Palaeolithic Settlement of Asia*; Cambridge University Press: Cambridge, UK, 2009; ISBN 978-051-181-888-2.
- Dennell, R.; Martinón-Torres, M.; Bermúdez De Castro, J.; Xing, G. A demographic history of Late Pleistocene China. *Quat. Int.* 2020, 559, 4–13. [CrossRef]
- 216. Degroot, D.; Anchukaitis, K.; Bauch, M.; Burnham, J.; Carnegy, F.; Cui, J.; de Luna, K.; Guzowski, P.; Hambrecht, G.; Huhtamaa, H.; et al. Towards a rigorous understanding of societal responses to climate change. *Nature* **2021**, *591*, 539–550. [CrossRef]
- Willis, K.J.; Bennett, K.D.; Walker, D.; Lister, A.M. The impact of Quaternary Ice Ages on mammalian evolution. *Philos. Trans. R. Soc. Lond. B, Biol. Sci.* 2004, 359, 221–241. [CrossRef]
- 218. Binford, L.R. Constructing Frames of Reference: An Analytical Method for Archaeological Theory Building Using Ethnographic and Environmental Data Set; University of California Press: Oakland, CA, USA, 2019; ISBN 978-052-030-340-9.
- 219. Grove, M. Hunter-gatherer movement patterns: Causes and constraints. J. Anthropol. Archaeol. 2009, 28, 222–233. [CrossRef]
- 220. Hamilton, M.J.; Milne, B.T.; Walker, R.S.; Brown, J.H. Nonlinear scaling of space use in human hunter–gatherers. *Proc. Natl. Acad. Sci. USA* 2007, 104, 4765–4769. [CrossRef]
- 221. Zhu, D.; Galbraith, E.D.; Reyes-García, V.; Ciais, P. Global hunter-gatherer population densities constrained by influence of seasonality on diet composition. *Nat. Ecol. Evol.* 2021, *5*, 1536–1545. [CrossRef] [PubMed]
- 222. Ding, Z.L.; Derbyshire, E.; Yang, S.L.; Sun, J.M.; Liu, T.S. Stepwise expansion of desert environment across northern China in the past 3.5 Ma and implications for monsoon evolution. *Earth Planet. Sci. Lett.* **2005**, 237, 45–55. [CrossRef]
- 223. Ao, H.; Deng, C.; Dekkers, M.J.; Sun, Y.; Liu, Q.; Zhu, R. Pleistocene environmental evolution in the Nihewan Basin and implication for early human colonization of North China. *Quat. Int.* **2010**, 223–224, 472–478. [CrossRef]
- 224. Zhou, X.; Yang, J.; Wang, S.; Xiao, G.; Zhao, K.; Zheng, Y.; Shen, H.; Li, X. Vegetation change and evolutionary response of large mammal fauna during the Mid-Pleistocene Transition in temperate northern East Asia. *Palaeogeogr. Palaeoclimatol. Palaeoecol.* 2018, 505, 287–294. [CrossRef]

- Sunderlin, W.D.; Angelsen, A.; Belcher, B.; Burgers, P.; Nasi, R.; Santoso, L.; Wunder, S. Livelihoods, forests, and conservation in developing countries: An Overview. *World Dev.* 2005, *33*, 1383–1402. [CrossRef]
- 226. Qiu, Z. Quaternary environmental changes and evolution of large mammals in North China. *Vertebr. Palasiat.* **2006**, 44, 109–132, (In Chinese with English abstract).
- 227. Teaford, M.F.; Ungar, P.S. Diet and the evolution of the earliest human ancestors. Proc. Natl. Acad. Sci. USA 2000, 97, 13506–13511. [CrossRef]
- Roach, N.T.; Du, A.; Hatala, K.G.; Ostrofsky, K.R.; Reeves, J.S.; Braun, D.R.; Harris, J.W.K.; Behrensmeyer, A.K.; Richmond, B.G. Pleistocene animal communities of a 1.5-million-year-old lake margin grassland and their relationship to Homo erectus paleoecology. J. Hum. Evol. 2018, 122, 70–83. [CrossRef]
- 229. Ben-Dor, M.; Barkai, R. The importance of large prey animals during the Pleistocene and the implications of their extinction on the use of dietary ethnographic analogies. *J. Anthropol. Archaeol.* **2020**, *59*, 101192. [CrossRef]
- Johnson, A.L. Exploring Adaptive Variation among Hunter-gatherers with Binford's Frames of Reference. J. Archaeol. Res. 2014, 22, 1–42. [CrossRef]
- 231. Zhang, H.; Lu, H.; Wang, S.; Zhang, E.; Cosgrove, R.; Zhang, W.; Li, L. Consistent C3 plant habitat of hominins during 400–300 ka at the Longyadong Cave site (Luonan Basin, central China) revealed by stable carbon isotope analyses of loess deposits. *J. Hum. Evol.* 2017, 108, 1–10. [CrossRef]
- 232. Timmermann, A.; Yun, K.; Raia, P.; Ruan, J.; Mondanaro, A.; Zeller, E.; Zollikofer, C.; Ponce De León, M.; Lemmon, D.; Willeit, M.; et al. Climate effects on archaic human habitats and species successions. *Nature* 2022, *604*, 495–501. [CrossRef]
- 233. Huang, S.; Hong, H.; Bae, C.J.; Cheng, L.; Li, D.; Liao, W.; Yin, K.; Wang, C.; Wang, W. Paleoenvironmental background of the Early Pleistocene Gigantopithecus fauna in Bubing Basin, south China. *Quat. Int.* 2017, 434, 163–168. [CrossRef]
- 234. Pei, S.; Gao, X.; Wu, X.; Li, X.; Bae, C.J. Middle to Late Pleistocene hominin occupation in the Three Gorges region, South China. *Quat. Int.* **2013**, 295, 237–252. [CrossRef]
- 235. Pang, L.; Chen, S.; Huang, W.; Wu, Y.; Wei, G. Paleoenvironmental and chronological analysis of the mammalian fauna from Migong Cave in the Three Gorges Area, China. *Quat. Int.* **2017**, 434, 25–31. [CrossRef]
- 236. Bar-Yosef, O.; Eren, M.I.; Yuan, J.; Cohen, D.J.; Li, Y. Were bamboo tools made in prehistoric Southeast Asia? An experimental view from South China. *Quat. Int.* 2012, 269, 9–21. [CrossRef]
- 237. Gao, X.; Guan, Y. Handaxes and the Pick-Chopper Industry of Pleistocene China. Quat. Int. 2018, 480, 132–140. [CrossRef]
- Li, H.; Zhang, M.; Lotter, M.G.; Lei, L.; Li, D.; Kuman, K. Mobility and settlement dynamics of Large Cutting Tool makers in the subtropical forests of South China: A simulated ecological approach. J. Archaeol. Sci. Rep. 2022, 42, 103353. [CrossRef]
- Lu, H.; Yi, S.; Xu, Z.; Zhou, Y.; Zeng, L.; Zhu, F.; Feng, H.; Dong, L.; Zhuo, H.; Yu, K.; et al. Chinese deserts and sand fields in Last Glacial Maximum and Holocene Optimum. *Sci. Bull.* 2013, *58*, 2775–2783. [CrossRef]
- Xu, Z.; Lu, H.; Yi, S.; Vandenberghe, J.; Mason, J.; Zhou, Y.; Wang, X. Climate-driven changes to dune activity during the Last Glacial Maximum and deglaciation in the Mu Us dune field, north-central China. *Earth Planet. Sci. Lett.* 2015, 427, 149–159. [CrossRef]
- 241. Gao, H.; Li, Z.; Liu, F.; Wu, Y.; Li, P.; Zhao, X.; Li, F.; Guo, J.; Liu, C.; Pan, B.; et al. Terrace formation and river valley development along the lower Taohe River in central China. *Geomorphology* **2020**, *348*, 106885. [CrossRef]
- 242. van Buuren, U.; Prins, M.A.; Wang, X.; Stange, M.; Yang, X.; van Balen, R.T. Fluvial or aeolian? Unravelling the origin of the silty clayey sediment cover of terraces in the Hanzhong Basin (Qinling Mountains, central China). *Geomorphology* 2020, 367, 107294. [CrossRef]
- 243. Wang, B.; Wang, X.; Yi, S.; Zhao, L.; Lu, H. Responses of fluvial terrace formation to monsoon climate changes in the north-eastern Tibetan Plateau: Evidence from pollen and sedimentary records. *Palaeogeogr. Palaeoclimatol. Palaeoecol.* 2021, 564, 110196. [CrossRef]
- 244. Bridgland, D.R. River terrace systems in north-west Europe: An archive of environmental change, uplift and early human occupation. *Quat. Sci. Rev.* 2000, *19*, 1293–1303. [CrossRef]
- Chang, A.; An, Z.; Qiang, X.; Song, Y.; Fu, C. Formation of Fluvial Terrace and Its Tectonic and Climate Significance. *Geo-Mar. Lett.* 2005, 21, 8–11. [CrossRef]
- 246. Roebroeks, W. The human colonisation of Europe: Where are we? J. Quat. Sci. 2006, 21, 425–435. [CrossRef]
- 247. Yang, S.; Wang, F.; Xie, F.; Yue, J.; Deng, C.; Zhu, R.; Petraglia, M.D. Technological innovations at the onset of the Mid-Pleistocene Climate Transition in high-latitude East Asia. *Natl. Sci. Rev.* **2021**, *8*, nwaa053. [CrossRef]
- 248. Gao, X. Fire for hominin survivals in prehistory. Acta Anthropol. Sin. 2020, 39, 333–348, (In Chinese with English abstract).
- 249. Yi, W. Fire usage in the Zhoukoudian Peking-man Site: Evidence from "elemental carbon". *Quat. Int.* **2012**, 279–280, 549. [CrossRef]
- Wang, Y.; Chen, Y.; Hewitt, C.; Ding, W.; Song, L.; Ai, W.; Han, Z.; Li, X.; Huang, Z. Climate services for addressing climate change: Indication of a climate livable city in China. *Adv. Clim. Chang. Res.* 2021, 12, 744–751. [CrossRef]
- Shi, C.; Guo, N.; Zeng, L.; Wu, F. How climate change is going to affect urban livability in China. *Clim. Serv.* 2022, 26, 100284.
 [CrossRef]
- Hancock, A.M.; Clark, V.J.; Qian, Y.; Di Rienzo, A. Population Genetic Analysis of the Uncoupling Proteins Supports a Role for UCP3 in Human Cold Resistance. *Mol. Biol. Evol.* 2011, 28, 601–614. [CrossRef] [PubMed]

- Am. J. Hum. Genet. 2021, 108, 446–457. [CrossRef]
 254. Roberts, P.; Amano, N. Plastic pioneers: Hominin biogeography east of the Movius Line during the Pleistocene. Archaeol. Res. Asia 2019, 17, 181–192. [CrossRef]
- 255. Romanowska, I.; Gamble, C.; Bullock, S.; Sturt, F. Dispersal and the Movius Line: Testing the effect of dispersal on population density through simulation. *Quat. Int.* **2017**, *431*, 53–63. [CrossRef]

Disclaimer/Publisher's Note: The statements, opinions and data contained in all publications are solely those of the individual author(s) and contributor(s) and not of MDPI and/or the editor(s). MDPI and/or the editor(s) disclaim responsibility for any injury to people or property resulting from any ideas, methods, instructions or products referred to in the content.